











Policies and Practices for Responsible Governance

FIG Pacific Small Island Developing States Symposium
Novotel Conference Centre, Suva, Fiji
18 – 20 September 2013

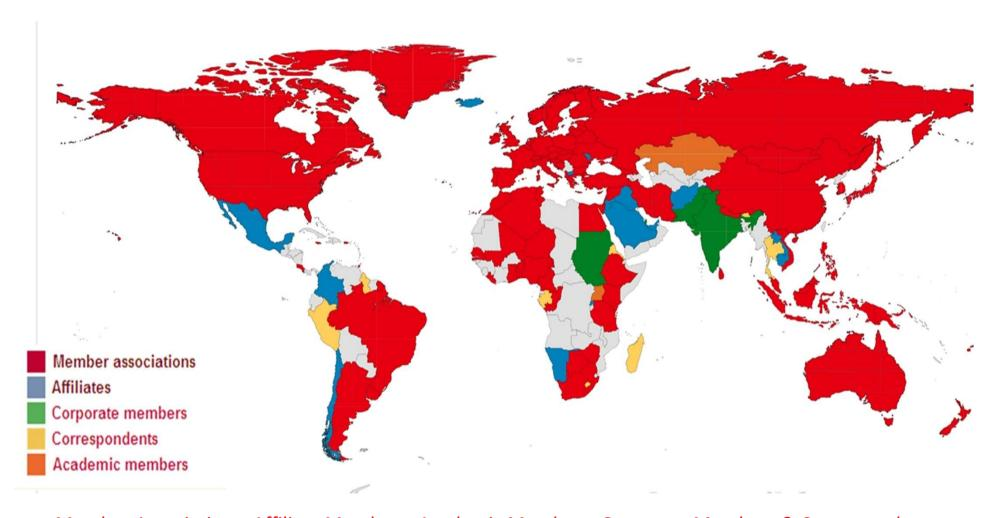












Member Associations; Affiliate Members; Academic Members; Corporate Members & Correspondents

120+ Countries







FIG Council

FIG Commission 1

Professional Practice **FIG Commission 2**

Professional Education

FIG Commission 3

Spatial Information Management

Commission 4

Hydrography and Administration of Marine Spaces **Commission 5**

Positioning and Measurement

Commission 6

Engineering Surveys

Commission 7

Cadastre and Land Management **Commission 8**

Spatial Planning and Development

Commission 9

Valuation and Management of Real Estate

Commission 10

Construction Economics and Management

Standards Network

Young Surveyors Network

Task Force for Africa

Task Force on Surveyors and Climate Change

Task Force on Property and Housing

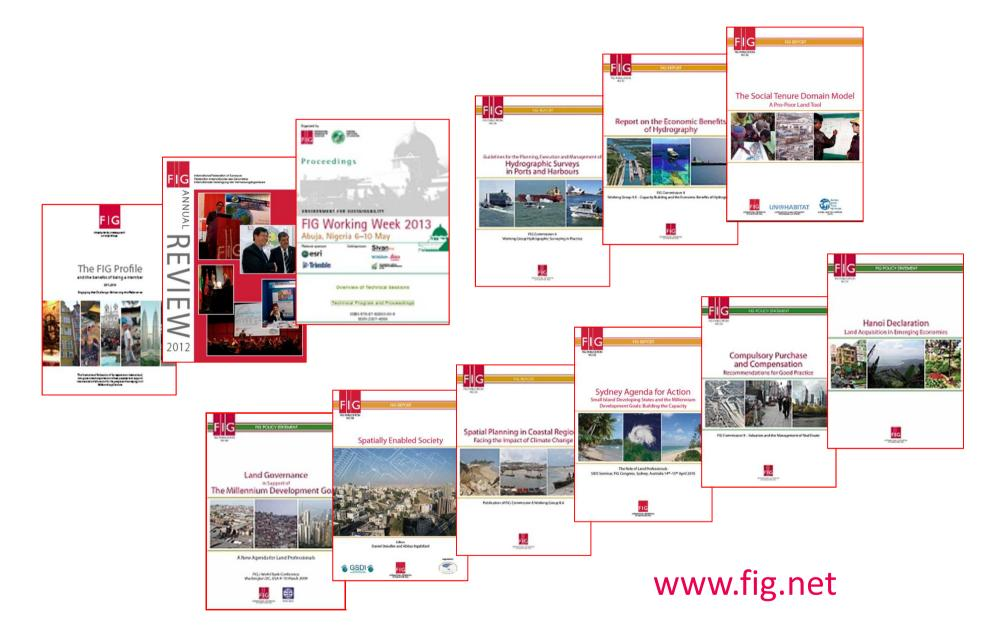
FIG Permanent Institution on History of Surveying and Measurement FIG International Office of Cadastre and Land Records

FIG Foundation





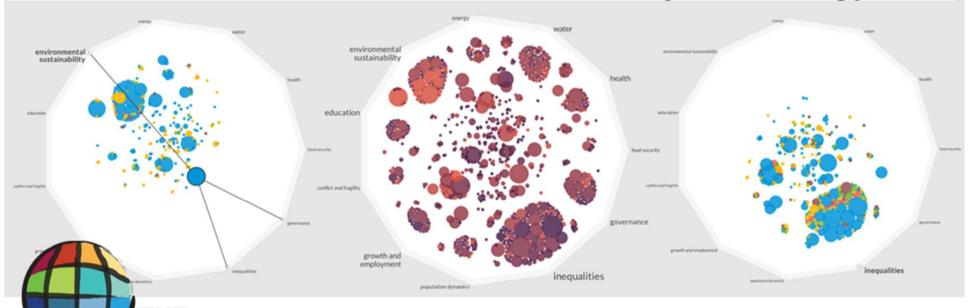








High-level Panel Note the Post-2015 Development Agenda



The High Level Panel Report is of the view that "business-as-usual is not an option. We concluded that the post-2015 agenda is a universal agenda. It needs to be driven by five big transformative shifts"







"Recognize the importance of comprehensive hazard and risk assessments, and knowledge and information sharing, including reliable geospatial information"

'The Future We Want' 2012 Rio +20 Conference





VOLUNTARY GUIDELINES ON THE

Responsible Governance of Tenure

OF LAND, FISHERIES AND FORESTS IN THE CONTEXT OF NATIONAL FOOD SECURITY

"We now have a shared vision. It's a starting point that will help improve the often dire situation of the hungry and poor"

Jose Graziano da Silva (FAO Director General) May 2012






Endorsed on 11th May 2012 by the United Nations Committee on World Food Security



Fédération Internationale des Géomètres International Federation of Surveyors VEIInternationale Vereinigung der Vermessungsingenieure





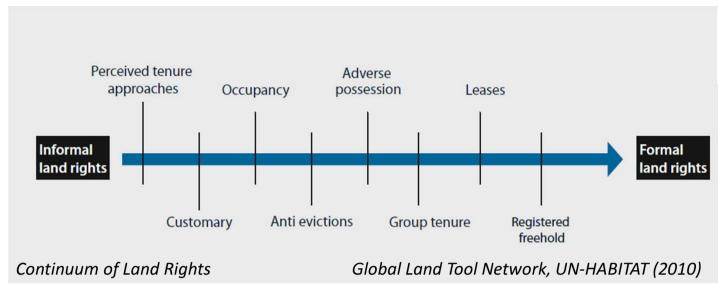


"Sound geospatial information is crucial for addressing the complex problems the world is facing today. These problems are global in nature and affect different regions, rural and urban areas alike, requiring coordinated efforts, more innovative and sophisticated approaches, as well as effective tools to ultimately guide our way to sustainable development"

> Prof. Paul Cheung (UN Statistics Division & GGIM Secretariat), February 2012









The Social Tenure Domain Model A Pro-Poor Land Tool FIG Publication No. 52

include rights that are documented as well as undocumented, from individuals and groups, from pastoralist and informal settlers, that are legal as well as extra-legal and informal

"Land is a scare resource involving a wide range of rights and responsibilities. When poorly managed, it can become contentious often leading to disputes, conflict, degradation and other problems, all of them drivers of slum development and poverty in urban areas."



(UN-Habitat)

Fédération Internationale des Géomètres International Federation of Surveyors Flatternationale Vereinigung der Vermessungsingenieure





INTERNATIONAL STANDARD ISO 19152

> First edition 2012-12-01



INTERNATIONAL STANDARD

ISO 19152

> First edition 2012-12-01

hic information — Land tration Domain Model (LADM)

graphique — Modéle du domaine de l'administration

Geographic information — Land Administration Domain Model (LADM)

Information géographique — Modèle du domaine de l'administration des terres (LADM)

Reference number ISO 19152:2012(E)

€ ISO 2012

Fédération Internationale des Géomètres International Federation of Surveyors VEIIC Internationale Vereinigung der Vermessungsingenieure







Fédération Internationale des Géomètres International Federation of Surveyors File Internationale Vereinigung der Vermessungsingenieure







The Third International Conference on Small Island Developing States will be held from 1 to 4 September 2014 in Apia, Samoa, will focus the world's attention on a group of countries that remain a special case for sustainable development in view of their unique and particular vulnerabilities.





Will spatial knowledge with responsible policies and practices be the key that unlocks the wealth of existing knowledge about social, environmental and economic matters leading to a sustainable future?; and Can surveying sciences and technologies, knowledge and practices provide the geography to "The World We Want"?











Novotel Conference Centre, Suva, Fiji 18 – 20 September 2013