Land cover Mapping of Pacific Island States





Symposium, Fiji Vilisi Qionitoga SPC/SOPAC

FIG Pacific Small Island

Development States



Secretariat of the Pacific Community

- > SPC is an international organisation that works in public health, geoscience, agriculture, forestry, water resources, disaster management, fisheries, education, statistics, transport, energy, human rights, gender, youth and culture to help Pacific Island people achieve sustainable development.
- > SPC's members are the 22 Pacific Island countries and territories that are the beneficiaries of its services, along with four of the original founding countries.
- SPC's work programme is determined by members, and all of its regional initiatives aim to support members' national policies and plans
- The SPC Applied Geoscience and Technology Division (SOPAC Division of SPC) is new, and began operation on 1 January 2011.





- > How it was initiated?
- Methodology and Data used
- Who does the mapping?
- > Preliminary Results
- > Constraints
- Digital Classification
- > Conclusion



Initiation

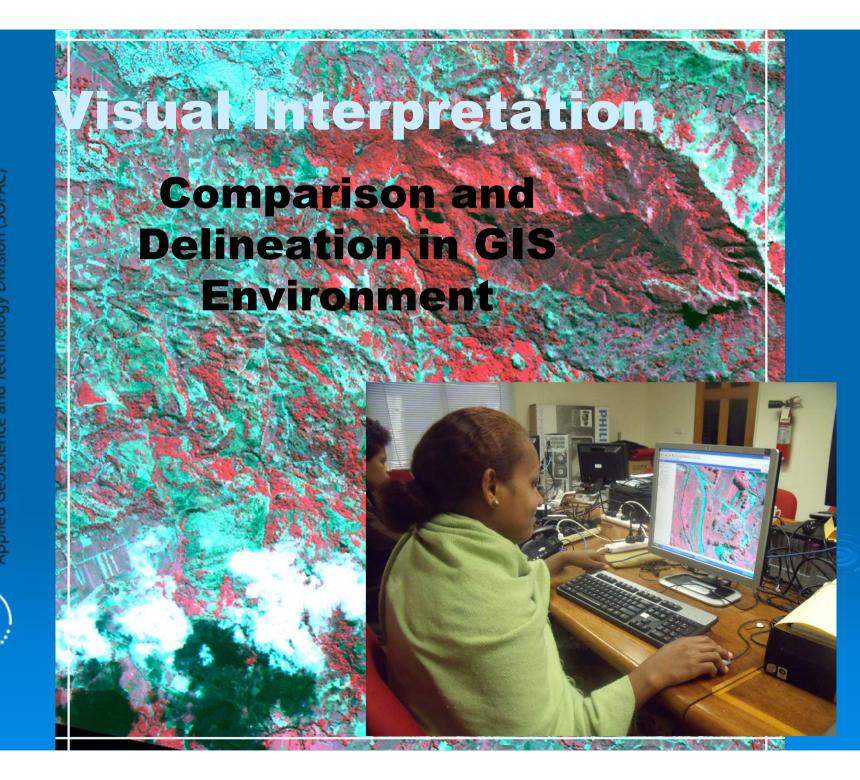
- > SPC-GIZ CCCPIR Programme Viti Levu
- Task carried out by Fiji DoA and DOF at SOPAC
- Scale 1:50,000 (Viti Levu and Vanualevu)
- USAID Food Security funded project
- Currently 1:10,000 for Fiji
- > Scale 1: 50, 000 (Solomon Islands)




Countries

- > Fiji Viti Levu, Vanualevu (1:50, 000)
 - Viti Levu, Vanualevu, Kadavu,Gau, Koro, Lau Group (1:10, 000)
- Solomon Islands Choisuel, Isabel,
 Western Province, Isabel, Malaita (1: 50, 000)
 Renel, Temotu, Choisuel (1: 10, 000)
- Samoa Upolu and Savaii (1: 10, 000)
- Kiribati all atolls (1: 10, 000)







Pre-Processing


- Image Stitching
- > Haze removal
- > Atmospheric correction
- > Pan-sharpening
- > Ortho-Correction



BND 2, 3, 5 Natural C




BND 3, 5, 7 FCIR

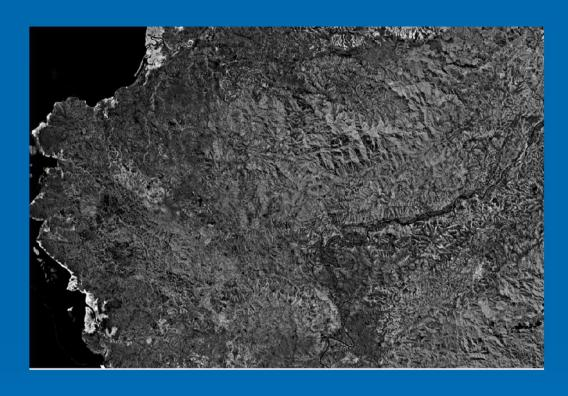


BND 3, 5, 6 FCIR RE

RETARIAT OF THE PACIFIC COMMUNI



Vegetation Index



Digitizing



Who does the mapping?

ce and Technology Division (SOPAC)













Fiji Land cover Mapping











Solomon Islands Land cover Mapping







Data access







Result of Stratification

- 1:50,000
- Sugarcane
- Forest
- MangroveCultivated land
- > Grassland
- New forest
- > Shrubs
- > Settlement
- Urban
- Bare land
- Pasture

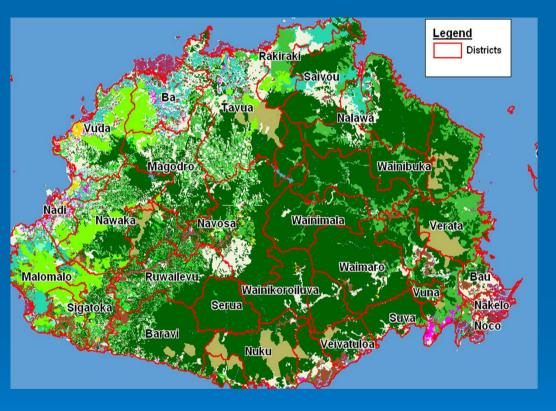
(Not Coconut)

- 1: 10, 000
- Forest (further stratified)
- Mangrove (further stratified)
- Sugarcane
- Grassland
- New forest
- > Shrubs
- Settlement
- Urban
- > Bare land
- Pasture
- Coconut
- Root Crops



Preliminary Results

•Viti Levu – 1:50,000



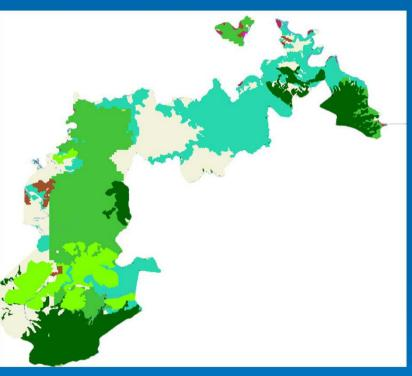


•Vanualevu Levu – 1:50,000



District Level

Rakiraki



 Legend
Class_Names
Forest
Mangrove
Cultivated Land
Grassland
Sugarcane
Shrubs
Urban
Settlement
Bareland
Pine Plantation
Hardwood Plantation
Coconut
Non-Forest
Water Bodies

Land cover Class	Area (ha)
Natural Forest	
	5516.313
Mangrove	
	175.6875
Cultivated Land	327.625
Grassland	
	7167.625
New Forest	4.1875
Pasture	0
Sugarcane	7231.5
Shrubs	0
Urban	0
Settlement	12.4375
Bare land	17.3125
Pine Plantation	
Temporary Sugarcane	2924
Tomporary Sugarcanc	0
Hardwood Plantation	0
	17.125

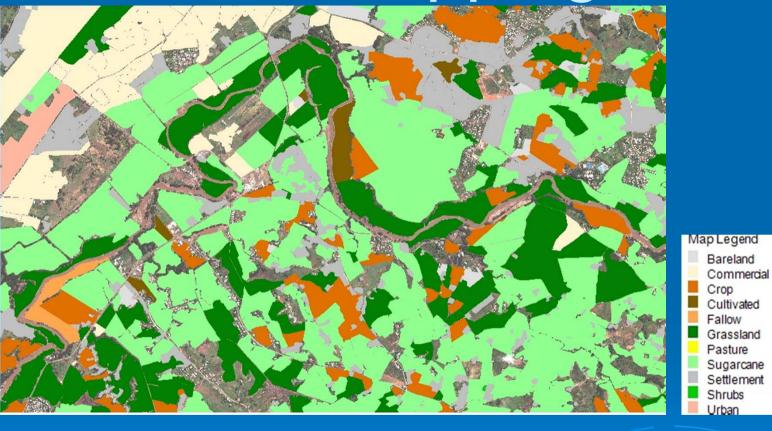


Solomon Islands



1:10,000 Mapping

THE PACIFIC COMMUNI




Land cover Mapping - 1:10,000

- SPC USAID Project Enhanced Climate Change Resilience of Food Production Systems– Fiji, Kiribati, Samoa, Solomon Islands, Tonga and Vanuatu
- WV2 8 Spectral bands
- Geo-eye 4 band multi-spectral



Large Image Size

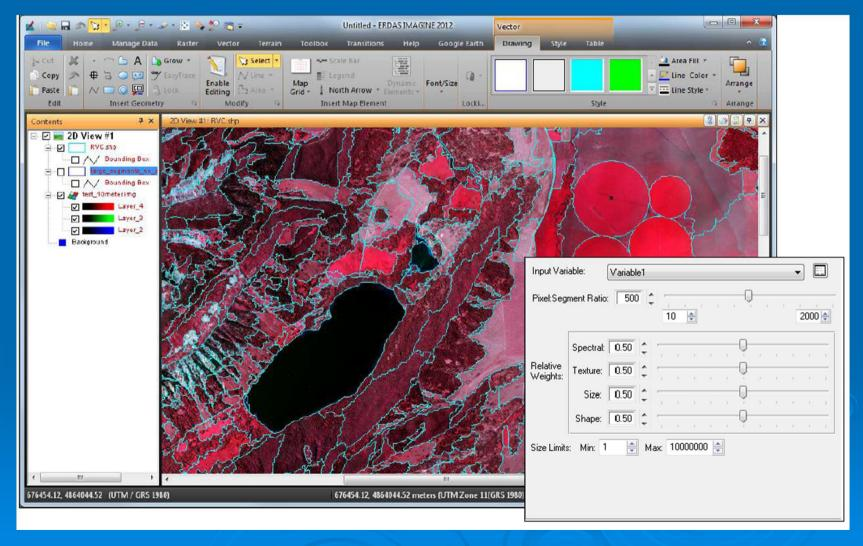


More detail – More time!






ERDAS Imagine 2013 extension "Objective"



Visual Interpretation after Segmentation

SECRETARIAT OF THE PACIFIC COMMUNITY Applied Geoscience and Technology Division (SOPAC





Summary

- Fiji DoA using satellite imagery
- Standard baseline for Climate Change
- Local knowledge of Fiji DoA and Forestry used.
- Communication and data sharing of vegetation and land cover information is facilitated between government departments.
- With various government ministries and departments involved in the interpretation, this facilitates collaboration and product consistency important for aggregating multi-scale vegetation data from local planning units to regional and national scales.
- Capacity building

