

#### **University of Warmia and Mazury in Olsztyn**

Faculty of Geodesy, Geospatial and Civil Engineering



## **Geodetic datums in Poland**

Joanna Kuczynska-Siehien

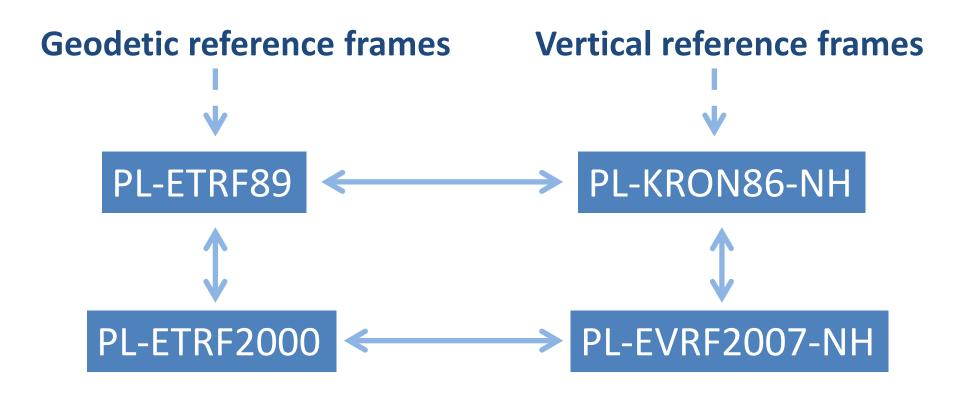


# FIG COMMISSION 5 TECHNICAL SEMINAR ON REFERENCE FRAMES IN PRACTICE





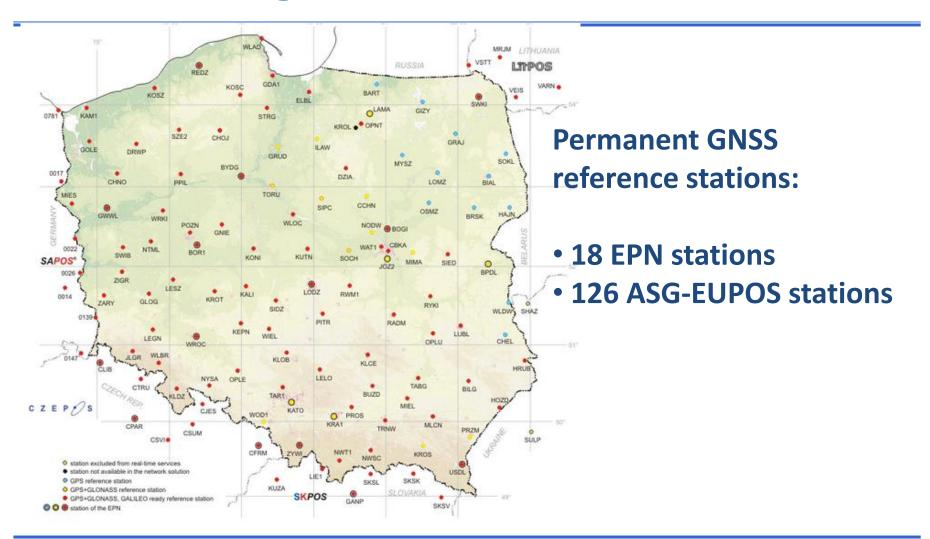
#### **Polish National Spatial Reference System**







## Realization of geodetic reference frames in Poland

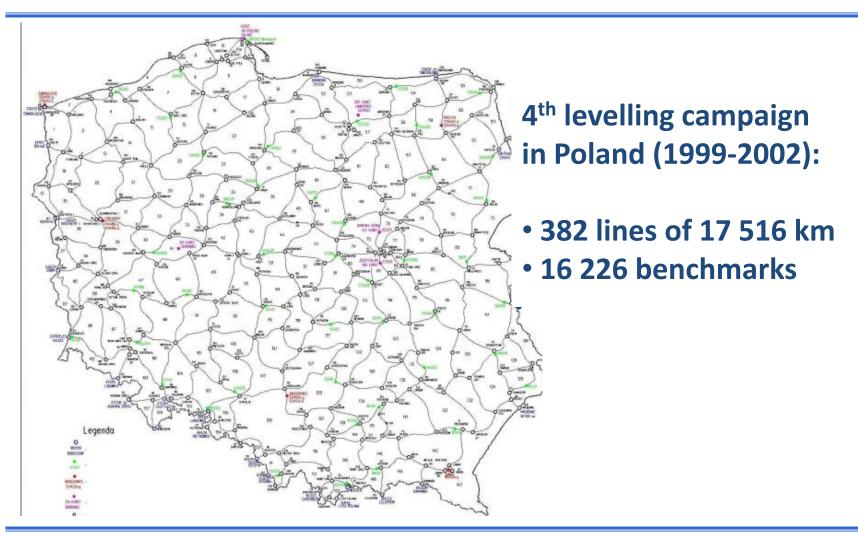








#### Realization of vertical reference frames in Poland







## **Challenges**

• Implementation of PL-EVRF2007-NH
PL-KRON86-NH can officially be used until 31 December 2019

 GNSS levelling quasi-geoid model: PL-geoid-2011

• Unification with global vertical datum gravity potential differences △W



