#### Republic of Vanuatu

Ripablik blong Vanuatu (Bislama) République de Vanuatu (French)





Flag

Coat of arms

Motto: "Long God yumi stanap" (Bislama) (In God we stand[1][2][3])

Anthem: "Yumi, Yumi, Yumi" (Bislama) ("We, We, We")



Capital (and largest city) Port Vila

(a) 17°45'S 168°18'E

Official language(s)

Bislama English French

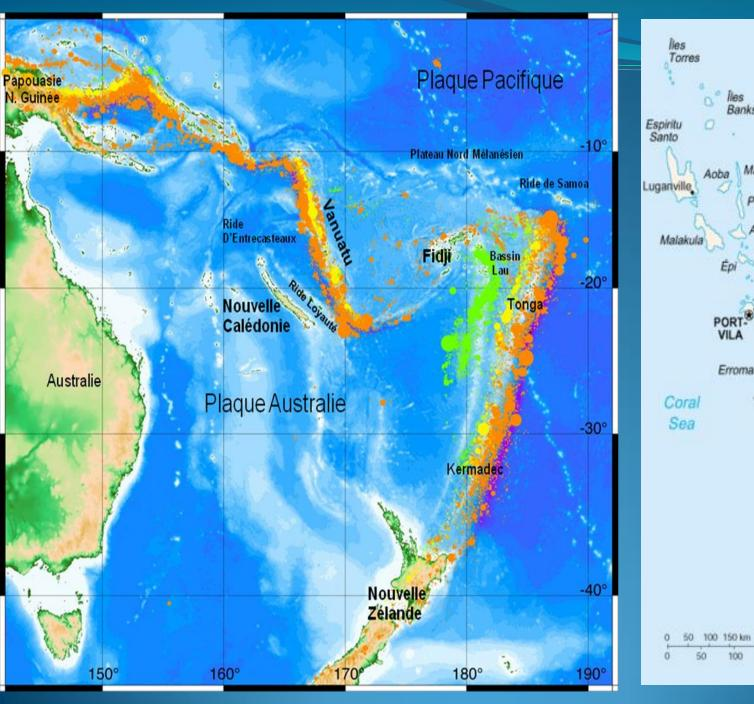
#### Presenter:

#### Mr Martin Sokomanu Surveyor General


Lands and Surveys Division

Department of Lands, Surveys and Registry Ministry of Lands and Natural Resources









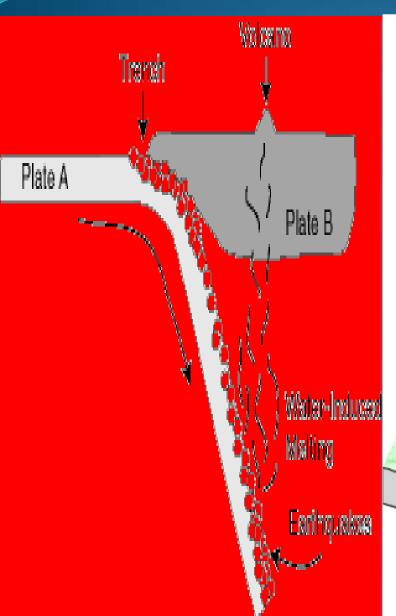
#### GEODETIC CONTROL NETWORK

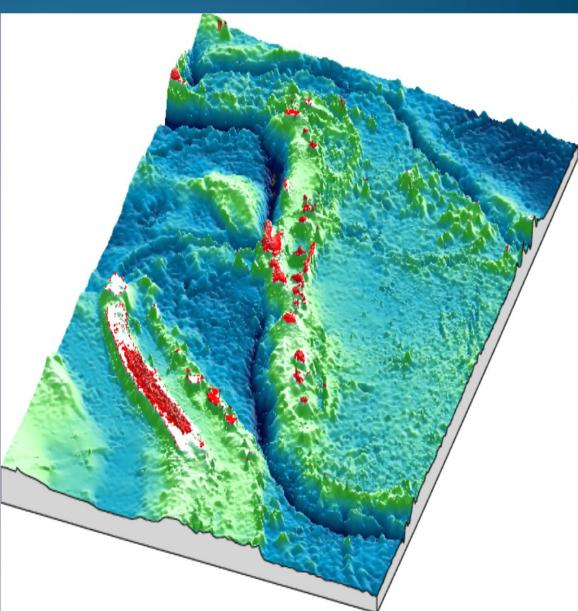


# GEODETIC CONTROL NETWORK



#### **GEOLOGY OF VANUATU**





#### CRUST MONITORING SURVEYS



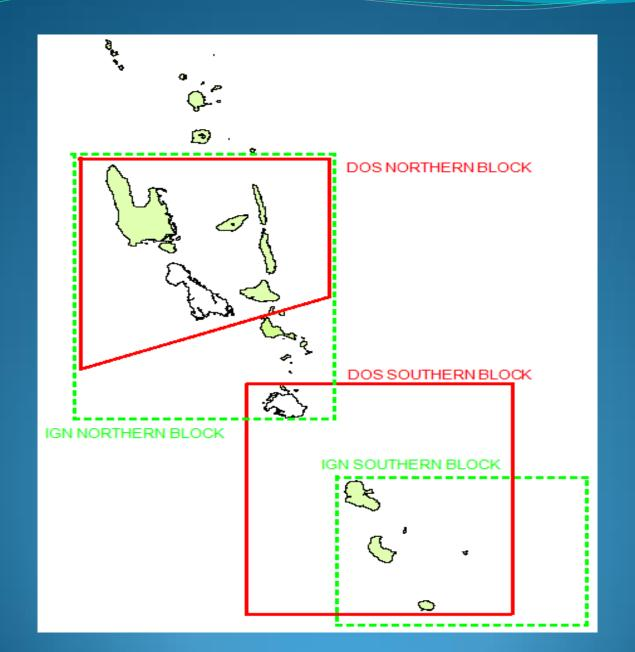




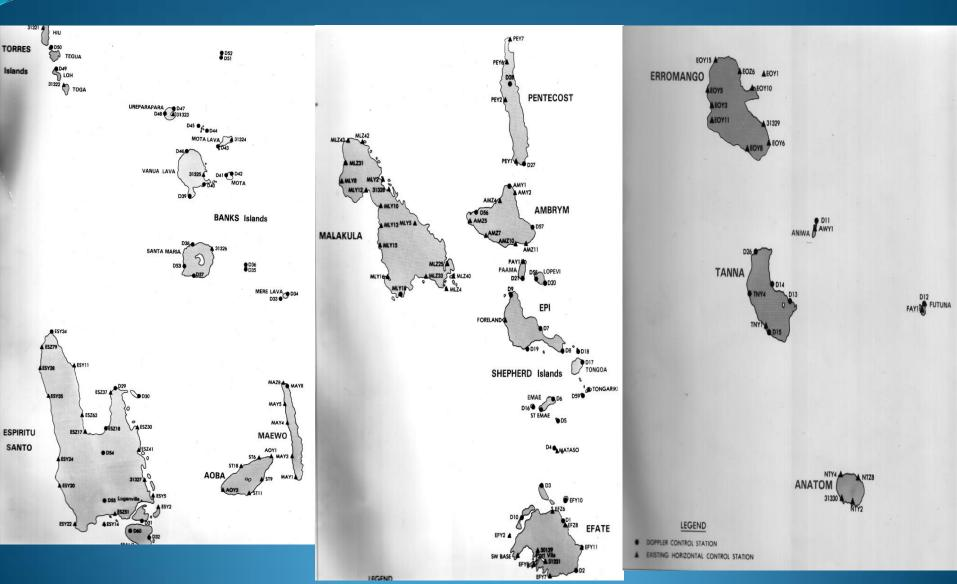
#### GEODETIC CONTROL NETWORK

- Institutions: 1960s 1980s
- INSTITUTE GEOGRAPHIC NATIONAL (IGN)
- DIRECTORATE OF OVERSEAS SURVEYS (DOS)
- Royal Australian Survey Corps (RASC)
- Institutions: 1990s 2013
- Institute de recherché pour le developpement (IRD)
- Geoscience Australia

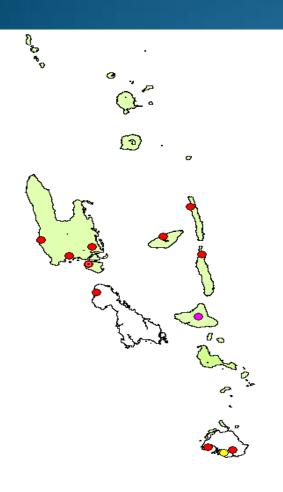
#### TWO DATUMS ON INTERNATIONAL SPHEROID



#### Operation ALGUM- Doppler Points



## IRD CGPS BASE STATIONS



- IRD CGPS Stations
- IRD Semi Permanent GPS Station
- Geoscience CORS Station





 1995 – Tide Gauge established by the National Tidal Facility of Flinders University in Australia, CORS Station by Geoscience Australia.



# WORKING TOWARDS A SINGLE UNIFIED DATUM

(VMG2012)


#### PORT VILA SEAWALL RECONSTRUCTION



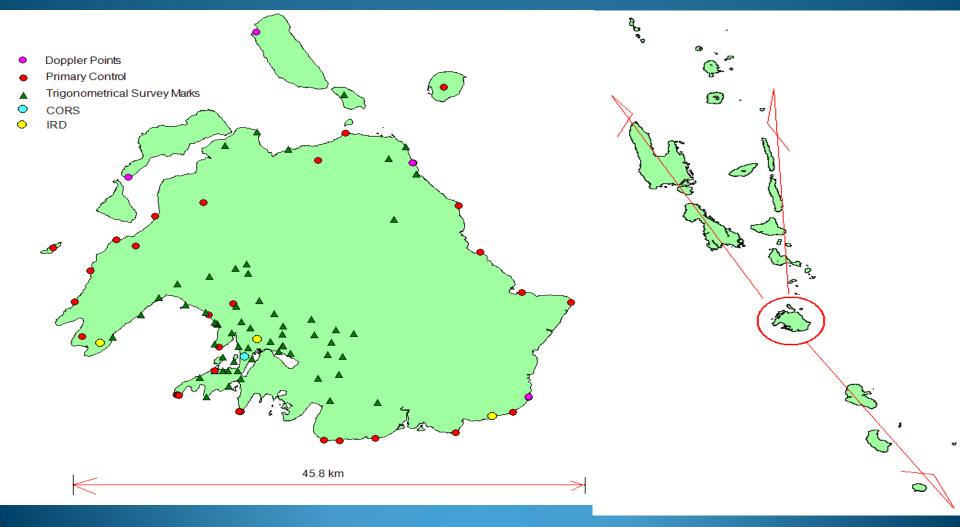




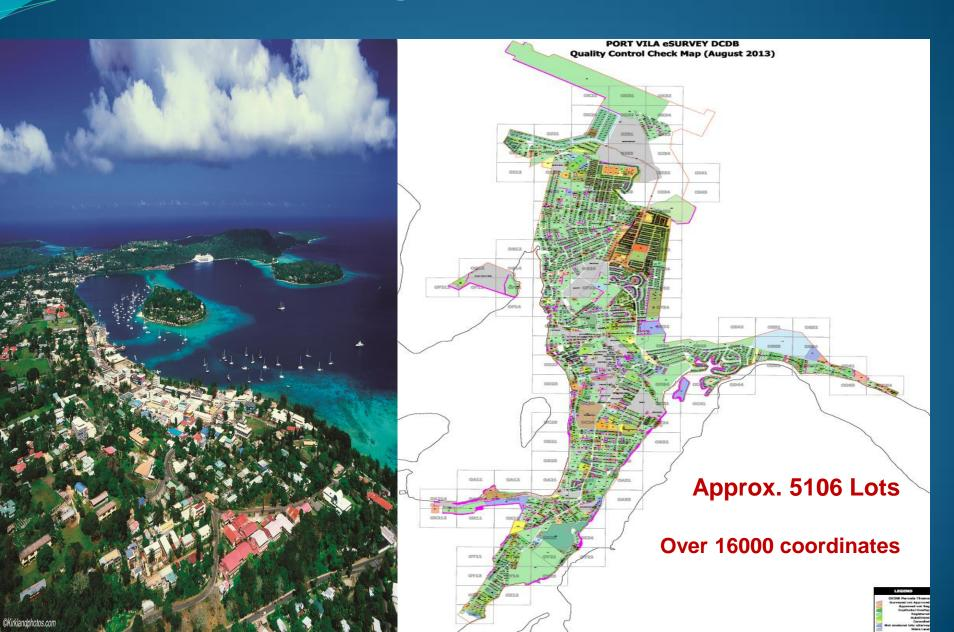
## Geoscience & IRD CORS



# Begin Planning requirements for a Single Datum for Vanuatu



#### **PORT VILA**



# MERCI BEACOUP



