### Smart World - Smart People Crowdsourcing in the Dutch Kadaster

kadaster

Daphne Bol, Magdalena Grus







### Crowdsourcing, comunity sourcing





### **Kadaster: a brief introduction**

Kadaster: the Netherlands' Cadastre, Land Registry and Mapping Agency



# Who we are, what we do and why we do it?



### **Kadaster services**





# **Crowdsourcing, community sourcing**

Networked society



Changes in society – impact on our product, services and relation with partners and users

(Technology, User interaction, Web-based working processes, eGoverment, Open data)



We moved towards sharing and opening




Figure: The number of connected devices (source: Cisco IBSG: April 2011)

Thinking and operating from the user's view and demands





**Pilot: Border Landmarks** 

Pilot: User's feedback system BRT





Land registration in Colombia

Forests paths









Check if "crowdsourcing" can be used to control the border landmarks between the Netherlands and Germany





#### Kadaster

Publishing the border landmarks with coordinates (searching via GPS) **Crowd** Giving the feedback via Smartphone / Website **Kadaster** Publishing the intended actions





### User's feedback system



➡ accessible for everyone,

weight we

good performance,

up-to-date topographical products

improving topographical data

collection (appliance of crowdsourcing)





Land registration in Colombia



Many small farmers are not able to prove in writing that they own a specific piece of land.



parcel boundaries measurment by means of app on the mobile phone.



a substantial cost reduction for the Colombian government.

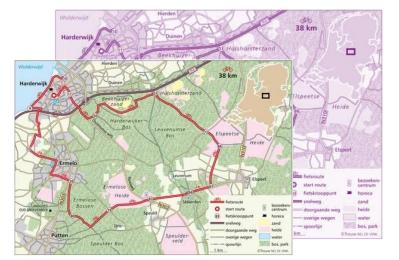




### The forest paths project



The National Dutch Forest Organisation (Staatsbosbeheer) are responsible for data on forests





Crowdsourcing to update the National Dutch Forest Organisation data.



The local forest rangers have since updated their digital files on forest paths in their region.



Kadaster is researching how to implement this method in the rest of the forests area in the Netherlands.



### Crowdsourcing as a part of education program





### Where did it start?



 The wish for more detailed maps specified for the emergency services

### Higher actuality of data

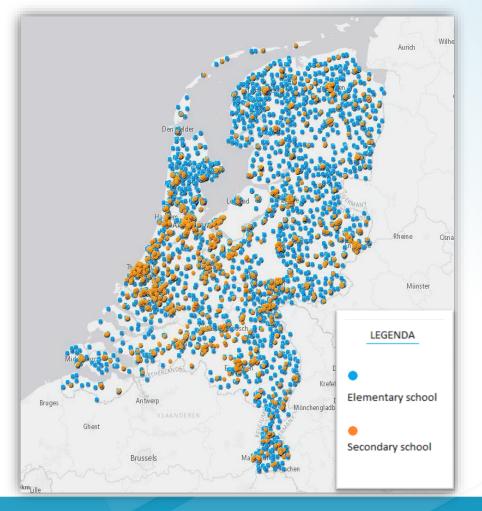
Data from the crowd as a solution?



### Challenges in crowd data...







### National coverage!

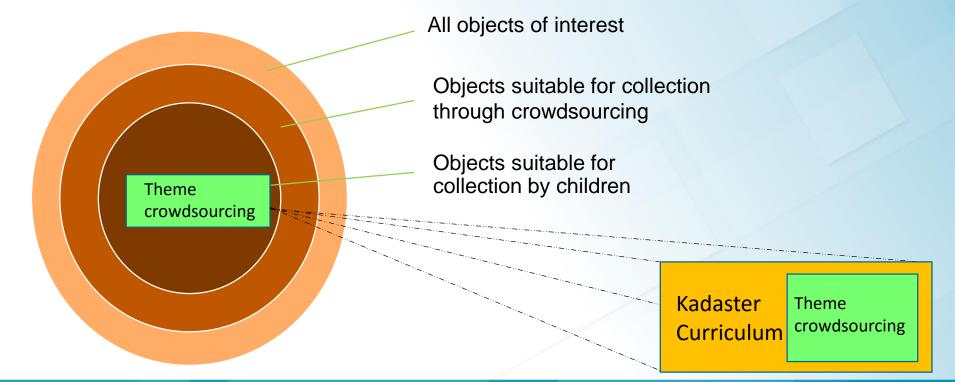
### 7000 primary schools 660 secondary schools

(Source: Dutch Statistic Institut, 2011)

#### 14 | FIG Young Surveyors

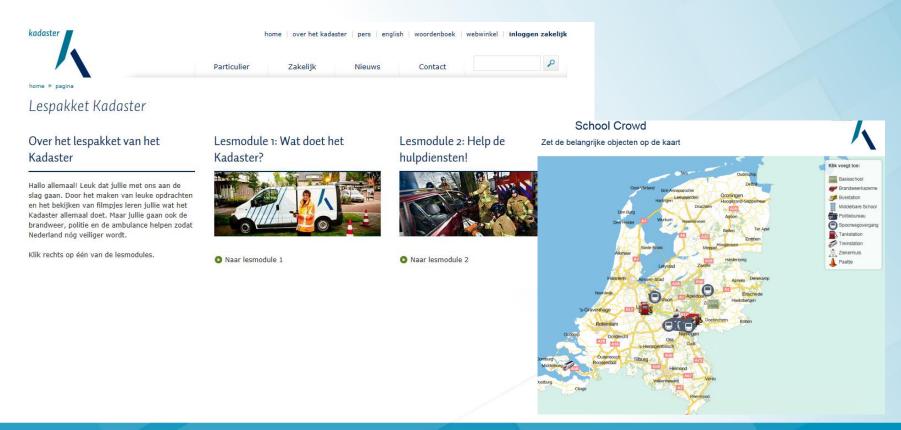
### kadaster

### Steps taken to develop the curriculum





### **Kadaster curriculum**





### **School visits**

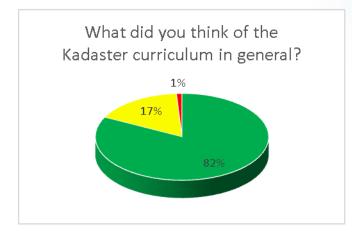




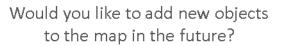


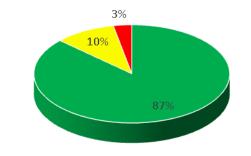


### **Results evaluation form**











### **Results data quality**

#### Method 1

Method: all children at one digiboard

Quality: 100%

- +: data is checked by all children and teacher
- -: one child at the time at the digiboard

#### Method 2

Method: Children in groups of 2/3 per computer (groups do not see pointed objects by other groups!)

Quality: many groups pointed the same objects on the map. This suggests a high accuracy.

- +: all children work with maps
- -: doubts about quality of single points

#### What does these results mean?

- If Kadaster wants to make sure that the collected objects are in the right place, the data have to be checked by the topograph → time consuming
- 2. If client is satisfied with nongruanteed quality of the datalayer the data can be provide to the specific client
- 3. Combination of above two: data will provided temporarily without quality stamp of Kadaster. In the mean time Kadaster checks the data and provide checked data at a later moment.



### **Question?**

