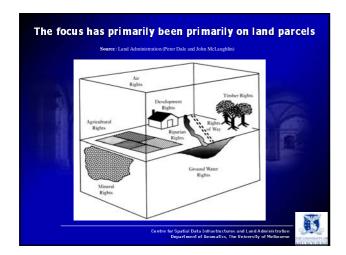
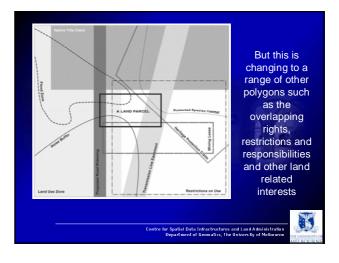


## Objectives of presentation Land administration systems continue to evolve Focus is wrongly on land administration reform since the driver is building land markets Land administration systems are evolving to support the marketing of complex commodities There are opportunities for land surveyors if they think "outside the box"




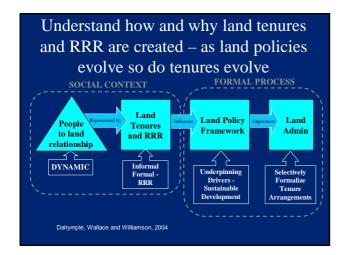



While complex commodities may look different than traditional land interests, they still rely on and build on the integrity of the cadastre.





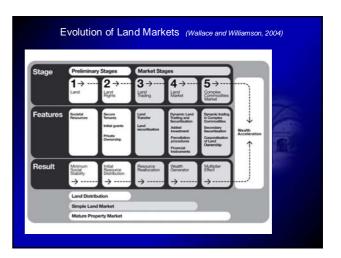







Lots of advice on building land administration systems but how much advice is there on building land markets?

Yet land administration systems to a large degree are built to facilitate land markets!





## **Opportunities**

- Using land information as a commodity particularly web applications
  - Focus on farmers, developers, real estate agents, environmental activists
- Issues in administering RRR in multi-unit titles (insurance, liabilities)
- Built environment spatial data
- How business is facilitated by "location"
- "Collect once use many" and interoperability

Centre for Spatial Data Infrastructures and Land Administration Department of Geomatics, The University of Melbourne



## Conclusion

- Growth of modern land markets and complex commodities, but little focus on understanding or building land markets
- Many land surveyors still focused on simple land trading
- Challenges and opportunities if we are prepared to think outside the box

Centre for Spatial Data Infrastructures and Land Administratio

