GeoSemantica as a Technological Platform to develop the Colombian Spatial Data Infrastructure

Julián Escallón
(julianescallon@yahoo.com)

Session: "TS 21 - SDI Data Issues I" Paper number: TS21.2

From Pharaohs to Geoinformatics FIG Working Week 2005 and GSDI-8 Cairo, Egypt April 16-21, 2005

CONTENTS

- INTRODUCTION
- GEOSEMANTICA AND ITS FUNCTIONALITY TO HELP INTEGRATE THE COLOMBIAN SPATIAL DATA INFRASTRUCTURE
- HOW GEOSEMANTICA COULD BE USED BY COLOMBIAN GOVERNMENT AGENCIES
- DEVELOPMENT OF A PILOT PROJECT FOR TESTING GEOSEMANTICA ADVANTAGES AND FURTHER STEPS
- CONCLUSIONS

INTRODUCTION

SPOTTING THE PROBLEM

How do we get Government Agencies achieving the best knowledge management with opportunity and effectiveness in technical processes regarding land information




Normal questions in knowledge
management
Evaluation Process:

Is the captured information enough?

Do data have appropriate quality?

Is my knowledge good enough to establish conclusions?

How do we answer these questions without "knowing everything"?



GEOSEMANTICA AND ITS FUNCTIONALITY TO HELP INTEGRATE THE COLOMBIAN SPATIAL DATA INFRASTRUCTURE

THE GEOSEMANTICA PROJECT

- •It is under the framework of the Multinational Andean Project: Geosciences for Andean Communities (MAP:GAC).
- •Funded by the Canadian Government and leaded by Natural Resources Canada
- •GeoSemantica is a set of web services tools designed for integrating, translating and sharing information and knowledge assets.

GEOSEMANTICA

 GeoSemantica is a set of computing tools and information management practices that allows efficient data integration through the use of information technologies in a distributed network environment.

HOW IS ITS ARCHITECTURE?

- Based on a web services architecture which combines semantic web browsing with Internet GIS and knowledge discovery tools, that allows:
 - Shared knowledge

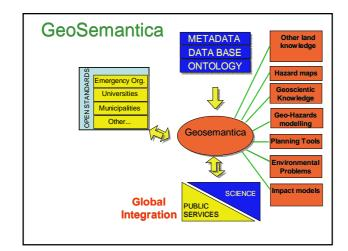
WHAT IS IT?

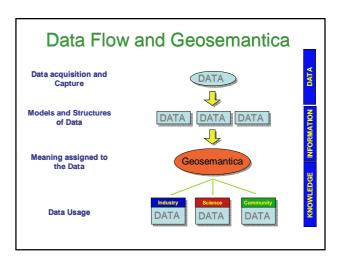
- Distributed interoperability
- Unlimited growth
- Data control by each node
- Data management by each node

WHAT IS ITS FOCUS?

 GeoSemantica is intended to help broaden and deepen both, awareness and understanding of sustainability issues in the context of collaborative learning and decision support.








What is in it?

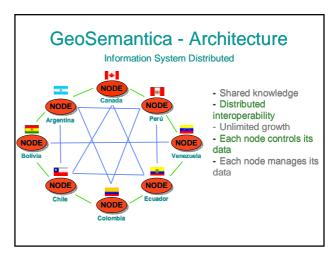


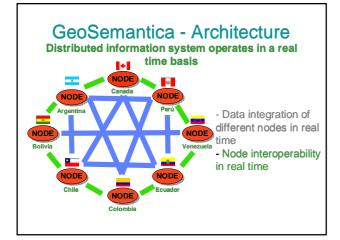
- Fully compliant with OGC standards and recommendations
 Most of it uses open
- •Most of it uses open source developments

OGC in **GeoSemantica**

- Interoperability
 - Other nodes
 - International Community
 - Government local and regional agencies
- Publication of Spatial Data
 - -WMS (Web mapping services)
 - WFS (Web feature services)
 - WCS (Web cover services)



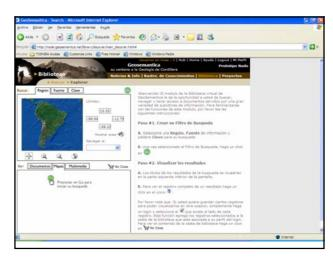


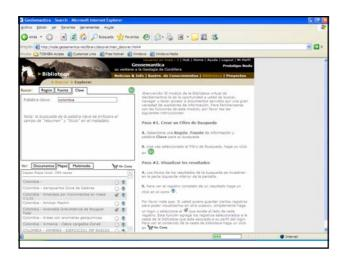


What information is already available?

- Functional prototype supporting different modules.
- 500+ layers of South America:
- Different themes and regions
 - Optical images for the whole region
 - SRTM images
- 80+ layers of Colombia from different agencies
- 45.000+ Metadata records not yet released to the public
- Geosemantica Version 1.0 just released for testing on early April, 2005.

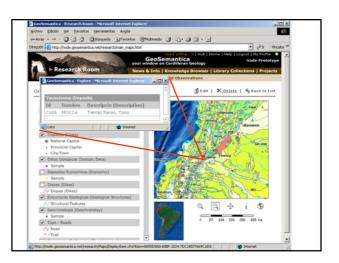




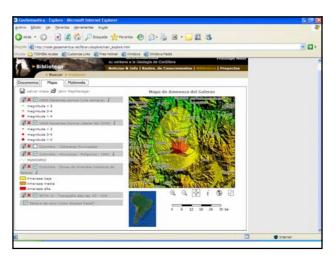








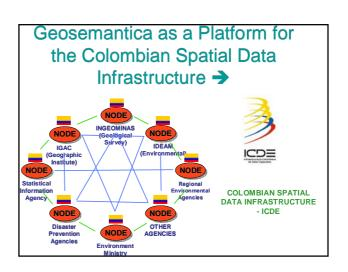




HOW GEOSEMANTICA COULD BE USED BY COLOMBIAN GOVERNMENT AGENCIES

The availability of GeoSemantica to government agencies: Canadian Government has offered Geosemantica to be used by any public agency in Colombia

Weaving the network: Colombian Agencies could be connected using the same topology and interface mechanisms as in the original setup, allowing all of them to be fully compliant with OGC standards and thus, with the connectivity required for a SDI.



DEVELOPMENT OF A PILOT PROJECT FOR TESTING GEOSEMANTICA ADVANTAGES AND FURTHER STEPS Lavers available Administrative and political boundaries (IGAC) Basic Pilot Project: Indian and Black Communities (IGAC) Project: Using the prototype node, 18 national geographic products from a few agencies have been setup for visualizing and combining with other data. National Parks (Environment Ministry) Total Coal Potential Map (UPME) Basic Geology (INGEOMINAS) Geochemistry Anomaly (INGEOMINAS) Gravimetric Anomaly (INGEOMINAS) Mining Cadastre (INGEOMINAS) Mining Inventory (INGEOMINAS) Initially, Geological Survey: INGEOMINAS Metallogenic Map (INGEOMINAS) Potential areas for precious and Basic metals (INGEOMINAS) Ground Water Points (INGEOMINAS) Geographical Institute : IGAC Seismic Hazards (INGEOMINAS) Mining and Energy Planning Agency (UPME) Instrumental Seismic ity (INGEOMINAS) Historic Seismicity (INGEOMINAS) Ministry of Environment (Minambiente) Galeras Volcanic Map (INGEOMINAS Machín Volcanic Hazard (INGEOMINAS) 12 Mass movement Phenomena (INGEOMINAS)

Steps to follow

- Node connections with Geosemantica Version 1.0, to be released on Mid 2005, starting with INGEOMINAS.
- Deployment of main node by IGAC with another project already in progress: "On line Geographic Information Services"
- Some other Agencies, besides INGEOMINAS and IGAC will start using Geosemantica as a platform for connecting and accessing other agencies` geographical information.
- Making the connections among nodes to enable future exchange abilities

CONCLUSIONS

- Many government agencies will be able to implement nodes for the Colombian Spatial Data Infrastructure in a straightforward way
 The intensive usage of GeoSemantica principles and integration tools among data providers and users could definitely foster the achievements of the Colombian Spatial Data Infrastructure.
 Thanks to the pilot project deployment, the advantages and achievements of geographic data integration could easily be shown to decision makers and future users, making it possible to involve more and more people at all levels.
 The sustainability of GeoSemantica depends on how all the integration technologies and standards are going to be assimilated by personnel of the participating government agencies.
 Despite these new possibilities, the Colombian Data

- Despite these new possibilities, the Colombian Data Infrastructure has still a long way to go to get proper agreements among agencies and government involvement in supporting and spreading of the initiative.