## The Mexican Spatial Data Infrastructure:



17 de abril de 2005

## Why a NSDI for México?

Because we need to increase the G.D.P.,

Because we must adapt us to the globalization,

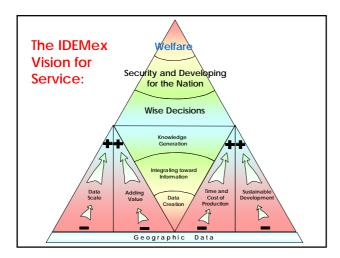
Because we must to invest for the future.

Because it helps to make successful nations,

Because it links science and government,

Because it links knowledge and decissions,

Because it is less costly to have it than don't have it



## Definition:


The *IDEMex* may be defined as the collection of resources, standards, technologies, policies, and the legal, administrative and organizational frames necessary for the effective development, compilation, management, access, distribution, sharing and use of spatial data.

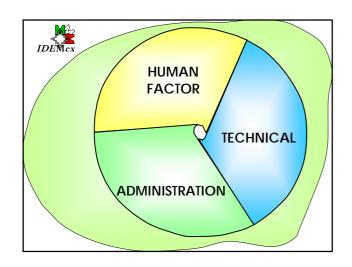
The concept extends beyond the definition of a classical infrastructure based on physical components, data and standards.

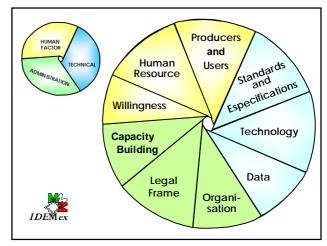
The **IDEMex** is highly inclusive and is moved by a spirit for sharing data and information in all ambits and levels of the society.

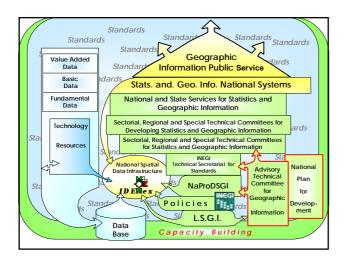


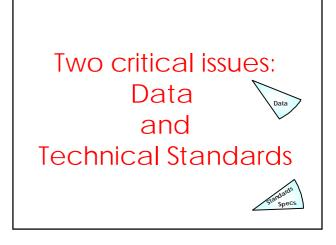
Dimensions and Components

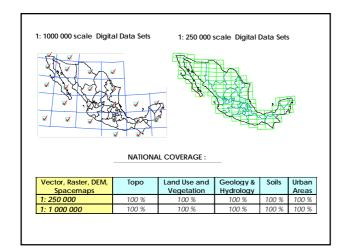


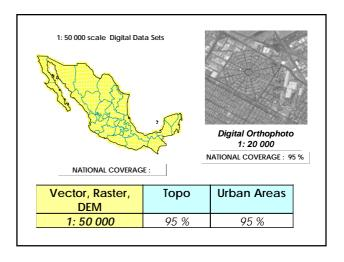


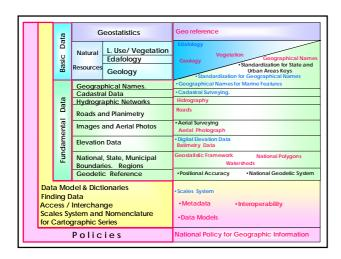














- · Build a National Policy for G.I.
- To Advance on the G.I. Programs for the Sectorial, Regional and Special Technical Committees.
- To design the main streams for Capacity Building.

