



Mesented at the Total 3D documentation to XR representation of Cultural Heritage buildings – The case of the Katholikon of St. Stephen, Meteora

Paper id: 11027

Charalabos Ioannidis, Sofia Soile, Argyro-Maria Boutsi*, Styliani Verykokou, Fotis Bourexis and Chryssy Potsiou













Με τη συγκρηματοδάτηση της Ελλάδας και της Ευρωπαϊκής Ένωσης





Presentation Outline

Objectives & The Case Study

Data Collection & 3D Modelling

The XR Platform

Contribution & Future Work









Objectives

Multi-representation of the restoration phases of a Byzantine church

Low-cost photogrammetric methodology for the 3D documentation of complex historic buildings.

 recording, analysis and monitoring of temporal changes

 facilitation of maintenance planning, interpretation and collaboration

Web-based XR platform for the visualization, dissemination & integration of the produced data.

eXtented Reality (XR): Virtual Reality (VR)
 & Augmented Reality (AR)

 various visualization modes, interaction tools and multimedia









16th century old church (Katholikon) of St. Stephen's Monastery in the UNESCO site of Meteora, Greece





newer room

Case Study

nave

ossuary

iconostasis



16th century old church (Katholikon) of St. Stephen's Monastery in the UNESCO site of Meteora, Greece frescoes of 1545, post-Byzantine period including the "24 Oikoi" of the Theotokos & depictions of full-body saints

ARRITOR

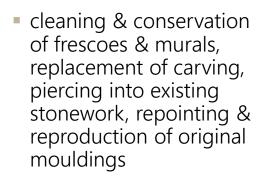


Restoration Work



16th century old church (Katholikon) of St. Stephen's Monastery in the UNESCO site of Meteora, Greece











Data capturing before (2018) & after (2019) maintenance works & interventions

- Outdoor: UAV flight (≈ 1450 vertical & oblique images)
- Indoor: Close-range photogrammetry (≈ 4500 images in total)
- Terrestrial measurements



- Canon EOS 6D camera, 24 mm
- 6,7 μm pixel size & 5472 x 3648 pixels resolution
- 43 GPCs Total
 Station equipment











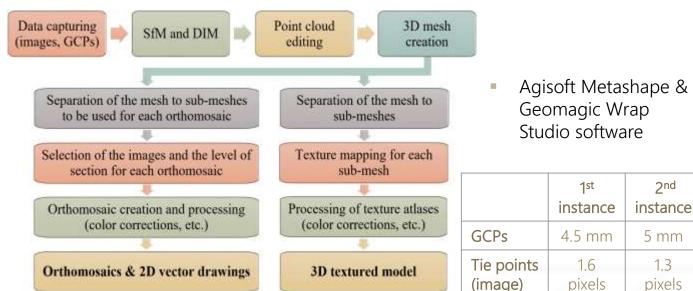
Data Processing



Image-based 3D modeling - Computer Vision algorithms

- Images orientation through SfM & DIM
- Dense point clouds
- 3D surface through Multi-view Stereo
- Separation of the mesh to sub-meshes for high-resolution texture mapping

CREANSED BY














Results of 3D Documentation

3D Textured Models









PONSONS International Constants Internatis Internationa ConstantsInternational Constants Internationa





Orthoimages



Northern section of St. Stephen's church

before

&

after the restoration works





Orthoimages



Initial State



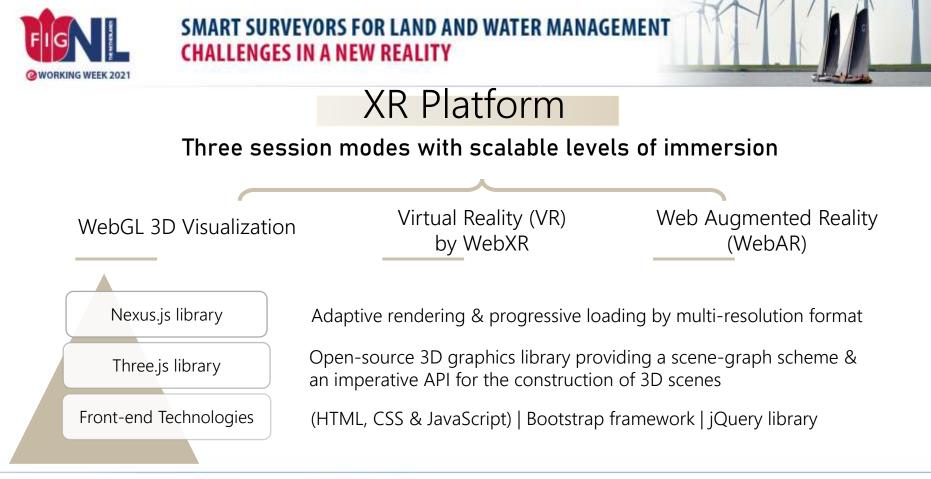
Current State





Orthoimages





CREAMSED BY FIG









XR Platform

Three session modes with scalable levels of immersion

WebGL 3D Visualization

Tween.js library:

 camera's position, field of view & aspect ratio for a smooth motion through a specific path in the 3D scene
 <Quadratic.In> interpolation Virtual Reality (VR) by WebXR

WebXR API:

 web content with Mixed Reality hardware
 compatible with a WebXR browser or 6DOF headsets
 <renderer.xr> enabled by WebGL renderer of Three.js Web Augmented Reality (WebAR)

AR.js & Handtrack.js libraries:

 marker-less AR based on hands tracking & recognition
 superimposition via the camera of a handheld device
 CNN hand detection model for location hands prediction







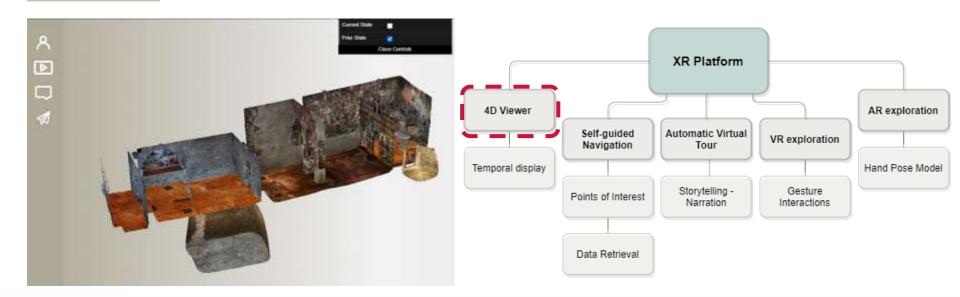






Tools of XR Platform

4D Viewer | Basic Visualization mode









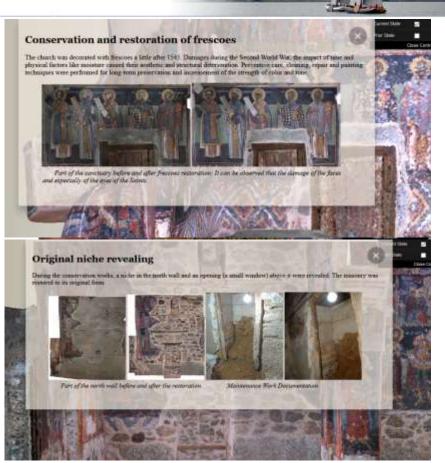


Self-Guided Virtual Tour

- Simulation of the user's vision for a natural perspective of walking around the church
- First-person camera & control with arrow keys
- 3D arrow for orientation
- Clickable highlighted geometry as an annotation tool for points of interest

Annotations and Information retrieval

- Information about the architectural features, the structure and the state of conservation
- Photographic & conservation documentation





Automatic Virtual Tour

- The camera path of the automatic navigation tour through the various sections of the church
- Brief descriptions in the form of subtitles imitating a narrative storytelling
- Sequential seamless animations of the camera







Web VR free exploration

- Specialized VR/XR gear or WebXR emulation plugin
- Compatibility check at runtime
- Camera crosshair for orientation to the camera's point of focus
- The floors and walls are outlined












Web AR exploration

- Pattern-based paradigm with hand detection model & robust tracking mode against occlusion
- Camera permission required
- 3D lines indicate the hand detection & tracking
- Instructions guidelines for the user
- Palm facing up as an attachment point where the 3D model is superimposed at a gived pose








Contribution & Conclusions

3D Modeling Workflow

- Documentation of maintenance and repair inspections carried out at regular intervals
- Digital conservation, sustainability
- Collaboration of multiple disciplines, dissemination







PLATINUM SPONSORS





Contribution & Conclusions

XR Platform

3D Modeling Workflow

- Documentation of maintenance and repair inspections carried out at regular intervals
- Digital conservation, sustainability
- Collaboration of multiple disciplines, dissemination

Future Work

- Integration of more features of WebXR
- Implementation without the need of dedicated XR devices
- Extensibily: Database management system, annotations, semantic segmentation classification etc.



Interactive visualization of spatial and temporal restoration changes, remoteaccess, content updating

 Knowledge sharing, simulation of on-site experience

PLATINE M SPONSORS

Researchers, scientists and professionals of the Cultural Heritage field

Simple users and potential visitors of the Cultural Heritage site







Acknowledgements:

This research has been co-financed by the European Union and Greek national funds through the Operational Program "Competitiveness, Entrepreneurship and Innovation", under the call RESEARCH–CREATE– INNOVATE (project code: T1EDK02859).





Με τη συγκρηματοδότηση της Ελλάδας και της Ευρωπαϊκής Ένωσης









