



11–15 SEPTEMBER 2022 Warsaw, Poland Volunteering for the future – Geospatial excellence for a better living

Commission 8 – Spatial Planning and Development















11-15 SEPTEMBER 2022 Warsaw, Poland

Volunteering for the future – Geospatial excellence for a better living

Agenda commission 8 meeting

1		1	٨	/	lcome
- 1	l -	- W	· w	1 1 1	\

- 2. Activities commission 8 term 2019 2022
- 3. Launch FIG report 'Land Consolidation
 - The Fundamentals To Guide Practice
- 4. Upcoming term 2023 2024
- 5. Questions and closure

Marije Louwsma

Marije Louwsma

Marije Louwsma, Walter de Vries,

Morten Hartvigsen

Kwabena Asiama

Marije Louwsma













11–15 SEPTEMBER 2022 Warsaw, Poland

Volunteering for the future – Geospatial excellence for a better living

Activities commission 8

- Working Group 8.1 Rural Urban dependency
 - Eugene Uchendu Chigbu, Michael Klaus, Rosy Liao
- Working Group 8.2 GIS tools for spatial planning (joint C3 + C8 WG)
 - Enrico Rispoli, Adriana Czarnecka
- Working Group 8.3 Urban Challenges (joint C7 + C8 + C9)
 - Claire Buxton, James Berghan, Erwin van der Krabben
- Working Group 8.4 Land policy instruments for spatial planning
 - Morten Hartvigsen, Walter de Vries, Wioleta Krupowicz, Rodrigue Bazame
- Working Group 8.5 African Water Governance (2 years)
 - Richard Pagett, Isaac Boateng













11–15 SEPTEMBER 2022 Warsaw, Poland

Volunteering for the future – Geospatial excellence for a better living

Commission 8 - Main activities term 2019 - 2022

- Land Governance for Equivalent Living and Working Conditions in Urban and Rural Areas; Qingzhou, China, 16-17 May 2019
- LANDNET Workshop 'territorial development challenges and opportunities'; Santiago de Compostela, Spain, 5-9 November 2019
- Two webinars with FAO about about respectively a legal framework for land consolidation (18 June 2020) and land banking (December 2020)
- Joint C3 and C8 workshop on "Spatial information management to optimize Spatial planning and Sustainable development" Prato, Italy, on July 20-21, 2021

More info: C8 annual reports













11-15 SEPTEMBER 2022 Warsaw, Poland

Volunteering for the future – Geospatial excellence for a better living

Commission 8 delivered 3 FIG reports



Good Practice for Resilience Planning to Address Water Governance Challenges in Africa



FIG Commission 8 – Spatial Planning and Development Working Group 8.5 on African Water Governance



GEOSPATIAL DATA IN THE 2020s – Transformative Power and Pathways to Sustainability



FIG Commission 3 - Spatial Information Management



Land Consolidation – The Fundamentals To Guide Practice



FIG Commission 8 - Spatial Planning and Development












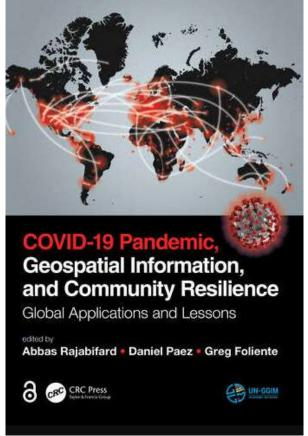
11-15 SEPTEMBER 2022 Warsaw, Poland

Volunteering for the future -Geospatial excellence for a better living

Commission 8 contributed to other publications as well





















11-15 SEPTEMBER 2022 Warsaw, Poland

Volunteering for the future – Geospatial excellence for a better living

3. Launch FIG report 'Land Consolidation – The Fundamentals To Guide Practice



Land Consolidation – The Fundamentals To Guide Practice



FIG Commission 8 - Spatial Planning and Development



LIST OF AUTHORS



Marije Louwsma is senior advisor at the interna of the Cadastre, Land Registry and Mapping Age lands. For FIG she chaired commission 8 Spatial velopment for the term 2019–2022. With MSc planning and geo-information management an professional interest focuses on an interdisciplina field of land administration, land use planning tion. She has published several articles, papers, among others.



Walter Timo de Vries (Prof. dr. ir.) is Chair of Lar the Technical University of Munich (TUM) since 20 Program Director Geodesy and Geoinformation Master and PhD programs in Land Manageme Science. He has worked since in numerous interr Asia, Africa and South America, dealing with lan land reform, urban and rural development, geostructures and professional training and education dastre and spatial planning and development. He interests at TUM include smart and responsible lurban and rural development and land consolidations.



Morten Hartvigsen is since 2015 working for t culture Organization of the United Nations (FAI for Europe and Central Asia, as Land Tenure Off as Chartered Surveyor in 1991 from Aalborg Ur In 2015, Morten Hartvigsen defended his PhD Th and land consolidation in Central and Eastern Eur 1991–2006 employed by the Land Consolidatio ish Ministry of Food. Since 2000, he has worked i land consolidation, land banking, land manage development and rural development.



Wioleta Krupowicz (PhD. Eng.) is an assistant p partment of Spatial Planning and Environmenta of Geodesy and Cartography, Warsaw University land). She is a certified real estate appraiser with focusing on social, environmental and economic areas, bottom-up community development, sus development and how digital technologies with r ods can support these processes. She is the repre sociation of Polish Surveyors (SGP) in FIG Young S




Maxim Gorgan is from 2020 Land Tenure Offic Agriculture Organization of the United Nations Office for Europe and Central Asia. He joined 2016 as International Land Tenure Consultant. Hididate at the Czech University of Life Sciences of Economics and Development. His research in from his professional experience and include ag kets, land abandonment, land consolidation as agement instruments.



Niels Otto Haldrup holds a degree in land su tral science from Copenhagen Agricultural Unit PhD from Aalborg University (2004). The early w Southern Africa. For some years, he was a full ti ter, he has worked with land consolidation in Th solidation Agency and in a private firm. He was and subsequently had short assignments in Arm



Kalle Konttinen is Head of Land Consolidation: Land Survey (Maanmittauslaitos). He has over 20





Adrianna Czarnecka is an Assoc. Prof. at the Department of Spatial Planning and Environmental Sciences, Faculty of Geodesy and Cartography, Warsaw University of Technology. She is a landscape architect with academic interest focusing primarily on rural landscape changes and landscape heritage aspects in participatory planning in rural development processes. Her research aims to investigate the social activities and practices that shape rural landscapes determining the resilience of rural areas to climate change.



Perica Ivanoski is an Agricultural Economist with over 20 years of experience in the analysis, formulation, implementation, and M&E of agricultural and rural development policies in CAP style. Since 2009 he designed and managed the introduction of land consolidation and land management policies supported by FAO, DLG, and the EU. Ivanoski has worked as a State Counselor and Deputy Minister in the Macedonian Ministry of Agriculture and in international consultancy. He holds a MSc in Agricultural Economy from the University of Reading, UK.



Anka Lisec is an associate professor at the University of I Faculty of Civil and Geodetic Engineering. Her research int cus on geospatial data processing and analysis, geoinform. GIS support for spatial decisions, with particular emphasis disciplinary fields of land administration and land manager combine engineering, technology, and natural sciences w sciences and humanities. In the field of land consolidation, volved in the preparation of guidelines at national and intelevels, e.g., FIG, UN FAO.



Kwabena Obeng Asiama is currently a lecturer at the De of Land Economy, KNUST, Ghana. Prior to this, he was a let the Geodetic Institute of the Leibniz University Hannover, He received his PhD. (2019) and MSc. (2015) from the Uni Twente (ITC) with a focus on Land Administration. Kwabe rently Chair of the FIG Young Surveyors Network, and the Clof the FIG Commission 8 on Spatial Planning and Developring Commission 8 on Spatial Planning Commission 8









11-15 SEPTEMBER 2022 Warsaw, Poland

Volunteering for the future – Geospatial excellence for a better living

PREWORD	5					
UMMARY6						
A GENERAL INTRODUCTION TO LAND CONSOLIDATION	8					
1.1 The unique character of land consolidation	8					
1.2 Land consolidation – its process and objectives	10					
1.3 Explaining terminology	11					
1.4 Tenure security and land consolidation	12					
1.5 Reading guide	13					
DIFFERENT FORMS OF LAND CONSOLIDATION	15					
2.1 Introduction	15					
2.2 Voluntary land exchange	17					
2.3 Voluntary land consolidation	17					
2.4 Majority-based land consolidation	19					
2.5 Mandatory land consolidation	19					
2.6 Organising land consolidation	19					
2.7 General preconditions for land consolidation	21					
2.8 Other land policy instruments	21					
PUBLIC PARTICIPATION	25					
3.1 Introduction to public participation	25					
3.2 The various natures of public participation	26					
3.4 Participation and form of land consolidation	29					
· · · · · · · · · · · · · · · · · · ·						
3.7 Considerations	33					
VALUATION	34					
4.1 Introduction	34					
4.2 Approaches and methodologies	34					
4.3 Valuation and form of land consolidation	37					
4.5 Financial aspects related to valuation	40					
DEVELOPING THE LAND CONSOLIDATION PLAN	45					
5.1 What does a land consolidation plan entail?	45					
· · · · · · · · · · · · · · · · · · ·	46					
5.3 The role of land tenure professionals in developing						
the land consolidation plan	49					
	A GENERAL INTRODUCTION TO LAND CONSOLIDATION 1.1 The unique character of land consolidation 1.2 Land consolidation – its process and objectives 1.3 Explaining terminology 1.4 Tenure security and land consolidation 1.5 Reading guide DIFFERENT FORMS OF LAND CONSOLIDATION 2.1 Introduction 2.2 Voluntary land exchange 2.3 Voluntary land consolidation 2.4 Majority-based land consolidation 2.5 Mandatory land consolidation 2.6 Organising land consolidation 2.7 General preconditions for land consolidation 2.8 Other land policy instruments PUBLIC PARTICIPATION 3.1 Introduction to public participation 3.2 The various natures of public participation 3.3 Participatory techniques in land consolidation 3.4 Participation and form of land consolidation 3.5 Participation and stakeholder group 3.7 Considerations VALUATION 4.1 Introduction 4.2 Approaches and methodologies. 4.3 Valuation and form of land consolidation 4.4 How to organize valuation 4.5 Financial aspects related to valuation DEVELOPING THE LAND CONSOLIDATION PLAN 5.1 What does a land consolidation plan entail? 5.2 The process of developing the land consolidation plan					

6	GIS TOOLS						
	6.1 The current situation	5					
	6.2 Preconditions to use GIS tools in land consolidation						
	6.3 Existing GIS tools						
	6.4 Country cases	5					
	6.5 Future developments – generic land consolidation software	5					
7	MONITORING AND EVALUATION OF LAND CONSOLIDATION PROGRAMMES AND PROJECTS	6					
	7.1 The purpose of monitoring and evaluation	6					
	7.2 Monitoring and evaluation of land consolidation projects	6					
	7.3 Project socio-economic impact assessments	6					
	7.4 Programme evaluation						
	7.5 Conclusions	6					
8	THE WAY FORWARD	6					
REI	REFERENCES						
LIS	LIST OF AUTHORS7						













11–15 SEPTEMBER 2022 Warsaw, Poland

Volunteering for the future – Geospatial excellence for a better living

4. Upcoming term 2023 – 2026

Chair elect: Kwabena Asiama

- Working plan 2023 2026
- Topics















11–15 SEPTEMBER 2022 Warsaw, Poland

Volunteering for the future – Geospatial excellence for a better living

5. Questions and discussion











