

11–15 SEPTEMBER 2022 Warsaw, Poland



Revitalization to Improve the Quality of Life (11765)

Arch. Przemysław Baster, Ph. D.

Department of Agricultural Land Surveying, Cadaster and Photogrammetry

Faculty of Environmental Engineering and Land Surveying

University of Agriculture in Krakow













XXVII FIG CONGRESS 11–15 SEPTEMBER 2022 Warsaw, Poland

Volunteering for the future – Geospatial excellence for a better living

Austrian Historical Survey Materials (18th and 19th century) to be discussed:

- Austrian First Military Survey (Josephinian Map, Josephinische Landesaufnahme), XVIII century
- Austrian Second Military Survey (Franciscan Map, Franziszeische Landesaufnahme), XIX century
- Austrian Third Military Survey, XIX century
- Austrian cadastre, XIX century







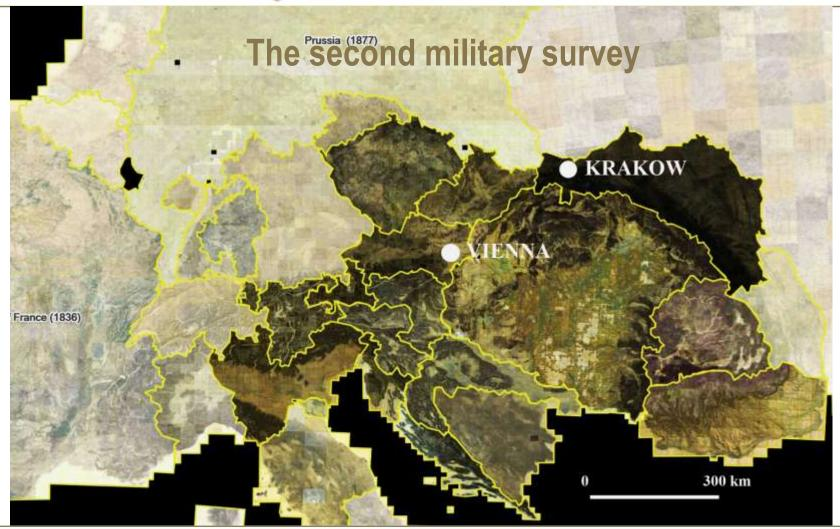






11-15 SEPTEMBER 2022 Warsaw, Poland

Volunteering for the future – Geospatial excellence for a better living



The second military survey, encompassing – at least in part – the territories of dozen European countries: Poland, Ukraine, Czech Republic, Slovakia, Hungary, Romania, Serbia, Croatia, Slovenia, Italy, Austria, and Liechtenstein.

Graphic signs by the author. Map source: www.mapire.eu.











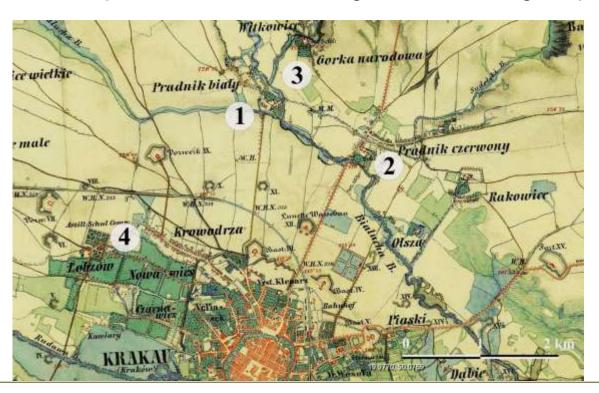


11-15 SEPTEMBER 2022 Warsaw, Poland

Volunteering for the future – Geospatial excellence for a better living

Famous garden estates nearby Krakow and villages far away from cities

The research makes it possible to adapt historical forms to today's needs, design appropriate spatial solutions, protect cultural heritage – historical geospatial excellence for a better living.















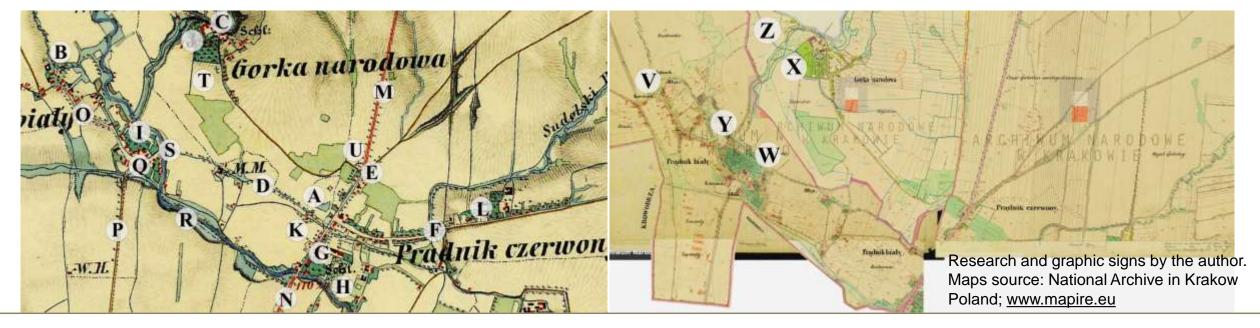


11-15 SEPTEMBER 2022 Warsaw, Poland

Volunteering for the future – Geospatial excellence for a better living

The second military survey and the Austrian cadaster

Their comparative analysis allows to reconstruct brilliant spatial solutions and elements, which currently do not exist or are hard to perceive. An overwhelming majority of those forms and solutions would be valuable today, so the results of the research can be applied to the landscape designing.











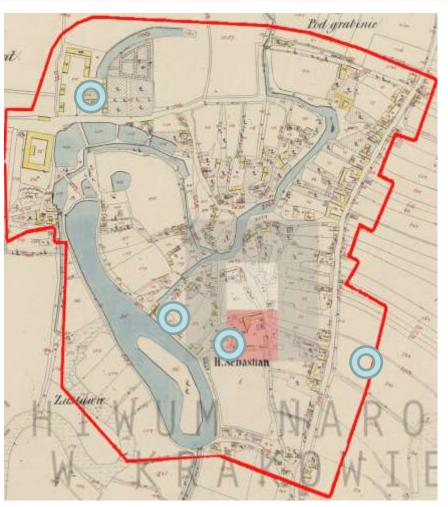




11-15 SEPTEMBER 2022 Warsaw, Poland

Volunteering for the future – Geospatial excellence for a better living





Strzelce Wielkie village

Spatial structure of the village has been determined by the Młynówka Stream and four buildings: manor house, wooden church, flour mill and tavern. Nearly all landscape form have been linked with them by compositional relationship.

Research and graphic signs by the author. Maps source: National Archive in Krakow Poland: www.mapire.eu













11-15 SEPTEMBER 2022 Warsaw, Poland

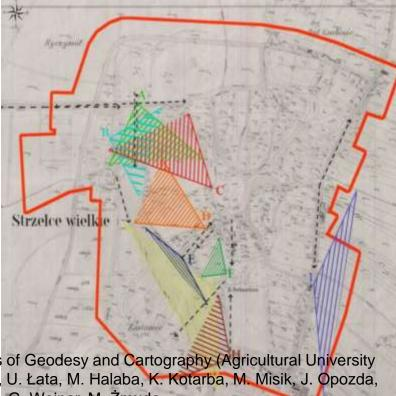
Volunteering for the future – Geospatial excellence for a better living

Strzelce Wielkie village



Historic (XIXth century): urban layouts, system of greenery, views





Research and graphic signs by the author and the students of Geodesy and Cartography (Agricultural University in Krakow): A. Jaromin, K. Guzik, P. Depczyńska, A. Homa, U. Łata, M. Halaba, K. Kotarba, M. Misik, J. Opozda, K. Relidzyński, P. Gac, S. Stus, N. Szkop, W. Tchórzewska, G. Wojnar, M. Żmuda.

Maps source: National Archive in Krakow Poland; www.mapire.eu.









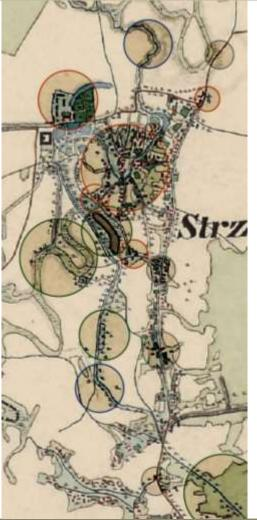




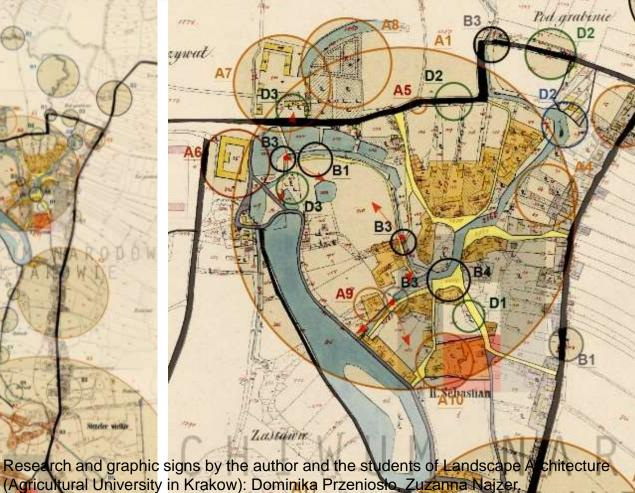
11-15 SEPTEMBER 2022 Warsaw, Poland

Volunteering for the future -Geospatial excellence for a better living

















Maps source: National Archive in Krakow Poland; www.mapire.eu



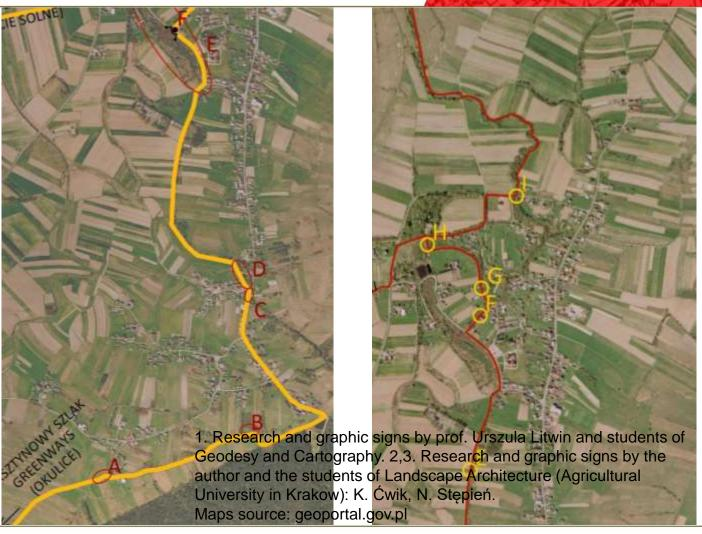


11-15 SEPTEMBER 2022 Warsaw, Poland

Volunteering for the future – Geospatial excellence for a better living

Historical comparison method. Guidelines and designs.

















11-15 SEPTEMBER 2022 Warsaw, Poland

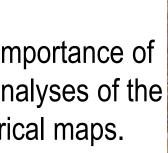
Volunteering for the future -Geospatial excellence for a better living

"The avenue" between famous Polish health resort in Horyniec-Zdrój...



... and church complex in Radruż (UNESCO)

The importance of the analyses of the historical maps.









Photos by the author, 2012

