Introducing the International GNSS Service (IGS)

Ms. Allison Craddock

IGS Central Bureau Director

Dr. Léo Martire

IGS Central Bureau Acting Deputy Director

NASA Jet Propulsion Laboratory,

California Institute of Technology; Pasadena, California, USA

Ms. Ashley Santiago

IGS Central Bureau Product Strategist and Governing Board Executive Secretary Raytheon Technologies; Pasadena, California, USA






International Federation of Surveyors (FIG) Congress and FIG Reference Frames in Practice Seminar 10-15 September 2022 Warsaw, Poland

01

About the IGS








IGS Mission


The International GNSS Service (IGS) provides, on an openly available basis, the highest-quality Global Navigation Satellite System (GNSS) data, products, services in support of: the Terrestrial Reference Frame; Earth observation and research; Positioning, Navigation and Timing (PNT); and other applications benefitting science and society





What is the IGS?

The IGS is a voluntary federation of over 200 self-funding agencies, universities, and research institutions in 43 countries/regions; working together to freely and openly provide high-precision GNSS satellite orbits to an ever-expanding global user community.





A technical service of the International Association of Geodesy (IAG)





Global Geodetic
Observing System



Global Navigation Satellite Systems (GNSS)



Satellite Laser Ranging (SLR)




Very Long Baseline Interferometry (VLBI)



Doppler Orbitography by Radiopositioning Integrated on Satellite (DORIS)* 02

IGS Components





IGS Components

- Networks of tracking stations
- Data Centers (DCs)
- Data Center Coordinator (DCC)
- Analysis and Associate Analysis Centers (ACs, AACs)
- Analysis Center Coordinator (ACC)
- Working Groups, Pilot Projects (WG, PP)
- Coordinators for products or components
- Central Bureau (CB)
- Governing Board (GB) and Committees
- Associate Members

IGS Network

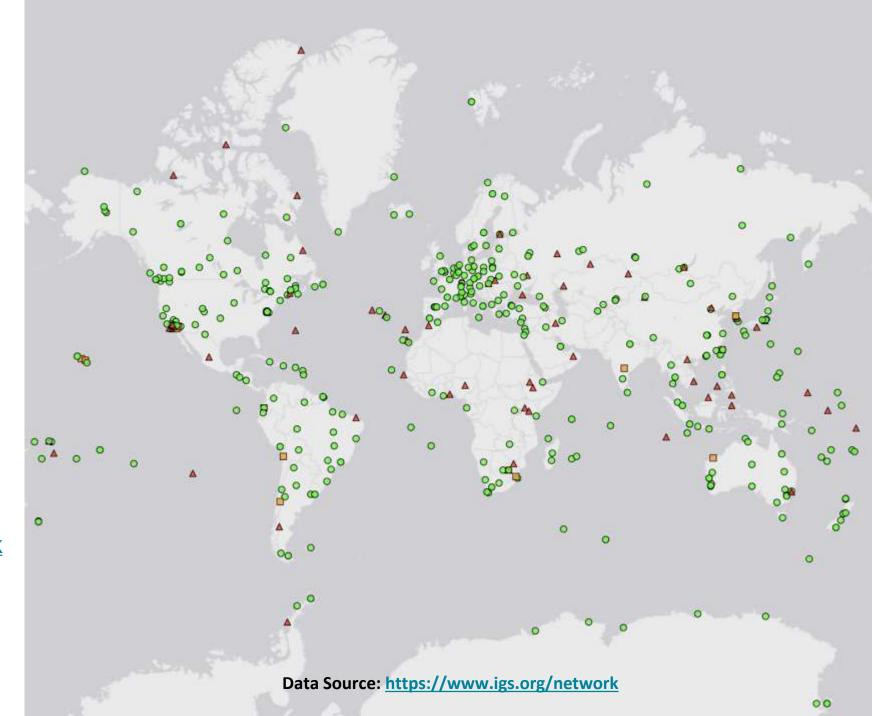
500+

Stations in over

100

Countries/Regions

To view all stations, visit https://www.igs.org/network





IGS Working Groups, Pilot Projects, and Service








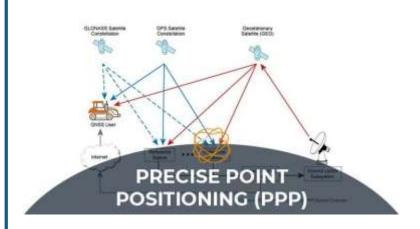









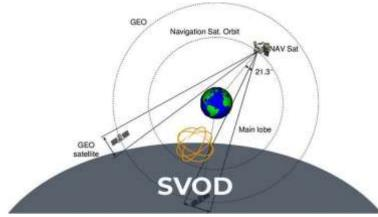
IGS Working Groups, Pilot Projects, and Service









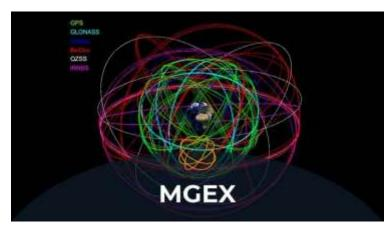






IGS Working Groups, Pilot Projects, and Service











03

IGS Events and Training Resources

Tour de l'IGS - Virtual Mini-Workshop Series IGS Workshops - Resources from past workshops Associate Member Open Meetings





IGS 2022 Virtual Workshop Presentations

Thank you to those who participated in the IGS 2022 Virtual Workshop! Please find the PDF presentation of each session below. Video links are marked by "(Video Only)." **Note:** Only Keynotes, SLM 2.0 Presentations, and Splinter Outbriefs were recorded. Workshop sessions were not recorded to allow for free discussion. If you have any questions, please contact the IGS Central Bureau (cb@igs.org)

ions Recommendations Resources Videos Participants	
S01 - Infrastructure Committee (IC), Data Centers (DC) and RINEX S	ession
Presentation Title	Presenter(s)
Infrastructure Committee (IC), Data Centers (DC) and RINEX	M. Bradke, R. Ruddick, W.
	Söhne, B. P. Michael, I. Romero
S02 - Clock Product Session	
Presentation Title	Presenter(s)
Clock Product Working Group (Coming Soon)	M. Coleman
S03 – Antenna Session Presentation Title	Presenter(s)
Antenna Working Group	A. Villiger
S04 – Ionosphere Session	
Presentation Title	Presenter(s)
Overview of the lonosphere Working Group	A. Krankowski
UPC-lonSAT recent contributions to ionospheric modelling	M. Hernández-Pajares
Generation and Validation of the Second IGS combined Real-Time Global Ionospheric Maps	N. Wang
IGS ROTI maps. Current Status and its extension towards equatorial region and southern hemisphere	I. Cherniak
Towards accounting alabel manning of the impenhers. Fusion faceibility for ICC and IDI with	



IGS 2022 Virtual Workshop

"Science from Earth to Space"

PRESENTATIONS NOW AVAILABLE





International GNSS Service

302 subscribers

SUBSCRIBE

HOME

VIDEOS

PLAYLISTS

CHANNELS

ABOUT





Discover the International GNSS Service

490 views • 3 months ago

IGS 2022 Virtual Workshop



To learn more about the workshop, visit https://igs.org/igs-ws-2022/ To view other workshop presentations, visit https://igs.org/igs-ws-2022/presentations (Note: Only keynotes, splinter...











IGS 2022 Virtual Workshop

IGS 2022 Virtual Workshop -

04 The IGS of the Future: 2021+ Strategic Plan



IGS Goals

Serving the community with facilitation, coordination, incubation, and advocacy in three strategic goals





GS INTERNATIONAL GNSSSERVICE

VISIT OUR WEBSITE IGS.ORG

Follow us on Twitter @igsorg

Follow us on LinkedIn /company/igsorg

Subscribe to our YouTube /igsorg



IGS Strategic Plan Matrix









GOAL 1

Multi-GNSS Technical Excellence Identify impediments to multi-GNSS in each working group and infrastructural component, and facilitate solutions to these blockages Coordinating (and tracking progress) the various multi-GNSS contributions (achievements) across all Working Groups and Infrastructural components Identify and incubate aspects of IGS component work that are in need of special attention to make a strong step toward multi-GNSS Advocate the benefit and critical need of Multi-GNSS through case studies, leadership, and demonstration

GOAL 2



Outreach and Engagement Facilitating collaborations with stakeholder organizations and groups to diversify and increase participation of IGS users and contributors

Coordinating outreach to relevant agencies & institutions, to attract and promote IGS scientific and user applications Incubating the next generation of IGS community members through Inclusion campaigns targeted at organizations and earlycareer scientists Advocating for standardization and interoperability essential to organizational sustainability and user community engagement

GOAL 3



Sustainability and Resilience

Facilitating integration and evolution as both a collaborative research program and operational service Coordinating technological and geographical infrastructural innovation and diversity Incubating organizational sustainability and resilience through personnel redundancy and modularity Advocating for open access geodetic and multi-GNSS data, products, and metadata via alignments with major United Nations frameworks and national/ regional agendas



IGS Products

The IGS collects, archives and distributes GNSS observational data sets of high quality to satisfy the objectives of a wide range of scientific and other high-end applications and experimentation. These data sets are used by the IGS to generate the following data products:

- High accuracy GNSS satellite ephemerides and related information
- Earth rotation parameters
- Coordinates and velocities of the IGS tracking stations
- GNSS satellite and tracking station clock information, timescale products
- Ionospheric information
- Tropospheric information