FIG CONGRESS 2022 WARSAW, POLAND Surveyors on Banknotes, **Coins and Stamps**

c. 540 AD Cassiodorus said: "... the land surveyor is like a judge: the deserted fields become his forum, crowded with eager spectators. You would fancy him a madman when you see him walking along the most devious paths. But in truth he is seeking for the traces of lost facts in rough woods and thickets.

<u>He walks not as other men walk.</u> His path is the book from which he reads; he shows what he is saying; he proves what he hath learned; by his steps he divides the rights of hostile claimants; and like a mighty river he takes away the field of one side to deposit them on the other."



NEW \$100 BANKNOTE

In circulation late 2020



DESIGN FEATURE MONASH SURVEYING



The artwork was produced from a photo of Monash surveying on the Outer Circle railway line in Melbourne and was taken circa 1889. Source: Papers of Sir John Monash, National Library of Australia, MS1884, Box 232, envelope F8a.

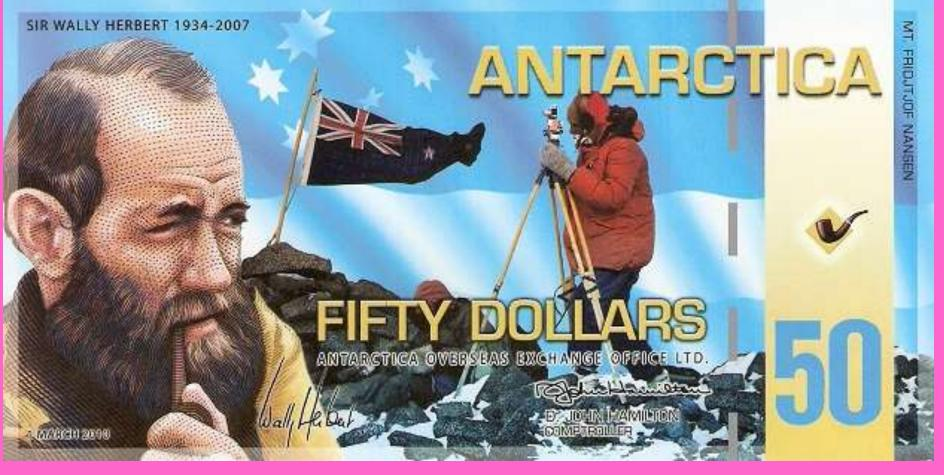


SIR JOHN MONASH SURVEYING ON THE NEW AUSTRALIAN \$ 100 NOTE!



HITTING THE GOLDEN NOTE WITH SURVEYOR MONASH AND OPERA PRIMA DONNA DAME NELLIE MELBA





SIR WALLY HERBERT SURVEYING ON THE \$ 50 NOTE ISSUED BY THE ANTARCTIC OVERSEAS EXCHANGE OFFICE LTD.

ROUNA NOR WILL P. DEMAN

1860 \$ 20 NOTE ISSUED IN THE USA BY THE MINERS & PLANTERS BANK OF NORTH CAROLINA



Belgium 1973 - 1000 francs P# 136 - Gerhard Kremer (Mercatore) (1512-1594)



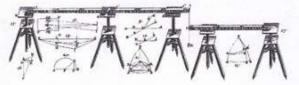
Croatia 1991 – 25 dinar P# 19 – Roger Joseph Boscovich (1711-1787)



Germany 1989 - 10 marchi P# 38 - Carl Friedrich Gauss (1777-1855)



5. EUROPSKI DAN GEODEZIJE I GEOINFORMACIJA 5TH DAY OF THE EUROPEAN SURVEYOR AND GEOINFORMATION



RUĐER BOŠKOVIĆ EUROPSKI GEODET GODINE 2016. SURVEYOR OF THE YEAR 2016.





FK ZAGREB 2/2016


CROATIAN HERO SURVEYOR/INVENTOR RUDER BOSKOVIC IS HONOURED ON TEN CROATIAN BANKNOTES, COINS & A STAMP AND AN FDC FOR EUROPEAN GEODETIC SURVEYOR OF THE YEAR 2016.

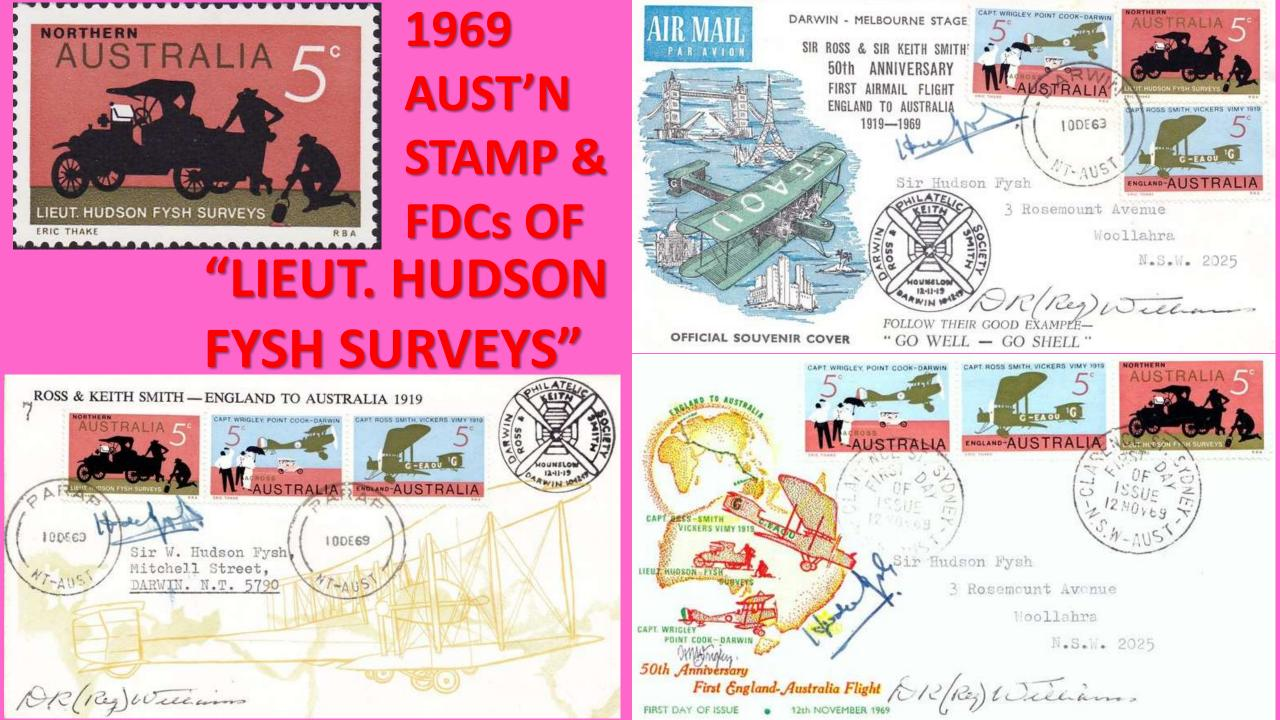


COLONEL WILLIAM LIGHT ALONGSIDE HIS PLAN OF ADELAIDE ON THE REVERSE OF THE \$ 5 AUSTRALIAN 1995 MASTERPIECES IN SILVER SET.




GOVDER'S "MOONTA" 1869-1969 C*ATENARY OF DAR"¹¹ DARWIN. N.T. 5790 1969 FDC WITH 1869 GOYDER SURVEY PARTY PICTURE AND ILLUSTRATION OF GOYDER'S SHIP "MOONTA"





1990 AUSTRALIAN FDC FOR THE 75TH ANNIVERSARY OF THE ROYAL AUSTRALIAN SURVEY CORPS WITH A 29 JUNE 1990 PARRAMATTA POSTMARK.



GILT BRONZE MEDALLION STRUCK FOR ISA CONGRESS IN SYDNEY 1988 ORGANISED BY JOHN BROCK.







SYDNEY HARBOUR BRIDGE COMMEMORATIVE MEDAL WITH THEODOLITE FOR OPENING MARCH 19, 1932.



NORTH CAROLINA SURVEYORS JOINT APPRENTICESHIP COMMITTEE MEDALLION FOR 40TH ANNIVERSARY 1961 TO 2001.

US GEODETIC SURVEY GEOCOIN WITH BILBY TOWER ON IT.



SE IN PERCE 会会会 GOD WE TRUST NATION DOLLAR

2011 US HALF DOLLAR FOR "US ARMY – SERVICE IN PEACE" WITH SURVEYOR AT INSTRUMENT.



US FRANKLIN MINT SILVER MEDAL GW FIRST SURVEYING EXPEDITION MARCH 11-APRIL 13, 1748.





ANDRESSER & SHO Wasannonnearoc Store and Contraction of the colifics analgeoficm. Surveyor of Sance

1970 FRANKLIN MINT SHOWING THE POINT OF BEGINNING OF PETERSBURG, ILLINOIS WITH LATITUDE, LONGITUDE AND SURVEYOR'S COMPASS & ABRAHAM LINCOLN PORTRAIT







MASON & DIXON SURVEYING NEAR A RECENTLY INSTALLED BOUNDARY STONE ON THE LINE THAT STILL BEARS THEIR NAMES IN c.1767

PEWTER COIN SHOWING SURVEYORS OF LOUISIANA SURVEYING THE BOUNDARY c. 1718 AT ITS ORIGIN





1970 US COLLECTOR COINS RUGGED AMERICAN SERIES: MERIWETHER LEWIS & WILLIAM CLARK



FRANKLIN MINT BRONZE MEDAL WITH SURVEYOR FOR "LAND ORDINANCE BECOMES LAW MAY 20, 1785"



MEDAL TO COMMEMORATE THE 200TH ANNIVERSARY OF THE FOUNDING OF HAGERSTOWN IN 1776 WITH FOUNDING SURVEYOR JONATHAN HAGER SURVEYING.



SURVEYING OF HENDERSON COUNTY KENTUCKY BICENTENNIAL 1792-1992 JOHN J. AUDUBON MUSEUM







3 x 2010 COINS FROM MALAYSIA TO MARK 125 YEARS OF JUPEM WHICH IS THE LAND SURVEYORS BOARD FOUNDED IN 1885





1995 EGYPT STAMP & FDC FOR EGYPTIAN SOCIETY OF ENGINEERS WITH SURVEYOR/ SCRIBE STATUE AND "sbz" SURVEY DEVICE.





LATVIAN

ISSUES

1 LATS COIN FROM 2009 & 40 SANTIMI STAMP & FDC FROM 2004

BRĀĻU KAUDZĪŠU ROMĀNAM "MĒRNIEKU LAIKI" - 125





VARIOUS COINS SHOWING THE STRUVE ARC FROM LATVIA AND UKRAINE WITH US COINS: **PROSPECTOR**/ SURVEYOR, **SURVEYOR INGOT** & ABRAHAM CLARK - SIGNER OF THE **US DECLARATION OF INDEPENDENCE**



SURVIEWOR To platthe order of authurad mam. Roads and rail om emdligss plaim they buill them all to his plan H.Abin Sherry

THE HAMILTON MINT





FIRST "SURVEYOR" STAMP - 1898 US 5c ISSUE WITH JOHN CHARLES FREMONT ON HILLTOP WITH A FLAG.

FIRST "SURVEYOR WITH INSTRUMENT" STAMP – 1944 US 3c ISSUE 75 YEARS SINCE THE COMPLETION OF THE TRANSCONTINENTAL RAILROAD. SURVEYOR ON RIGHT/HIS RODMAN TO THE LEFT OF THE STEAM TRAIN.



Young George Washington as a surveyor photo cachet with three one cent green Washington coil stamps perf. 10 horizontally postmarked January 27, 1939 at Washington, D. C.,

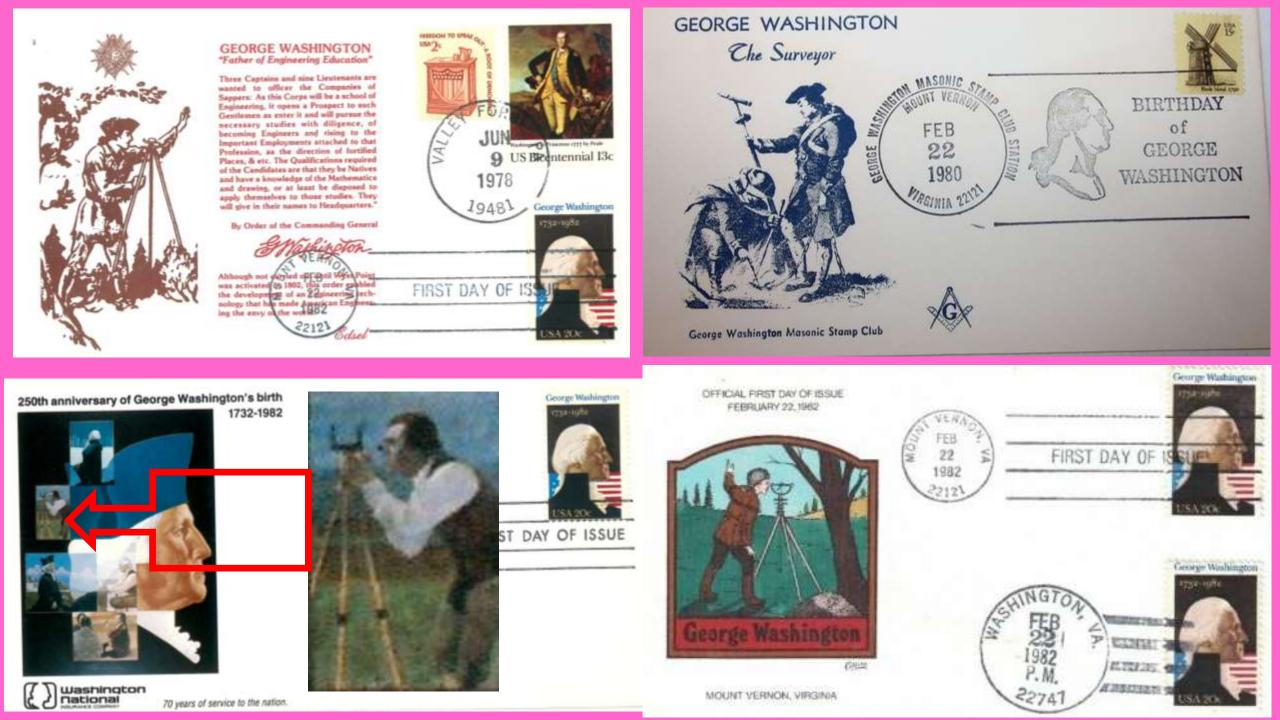
GEORGE WASHINGTON, THE GREAT US FIRST PRESIDENT SURVEYING ON Summing the Fairte Line **A NUMBER OF US FDCs!**

9:00 ///



The New Market Rotary Club sponsored a special George Washington Bi-Centennial cachet cover on Nov 23 1932. The cover contains a special Greetings information sheet relating to the Rotary project. Postmarked New Market Nov 23 2pm 1932 and Rock Island Nov 25 4pm 1932 ILL.

NEW MARKET. VIRGIN



SURVEYING IN THE EARLY DAYS

BATTLE OF

FALLEN TIMBERS

WATERVILLE, O.

9-14-20

AN

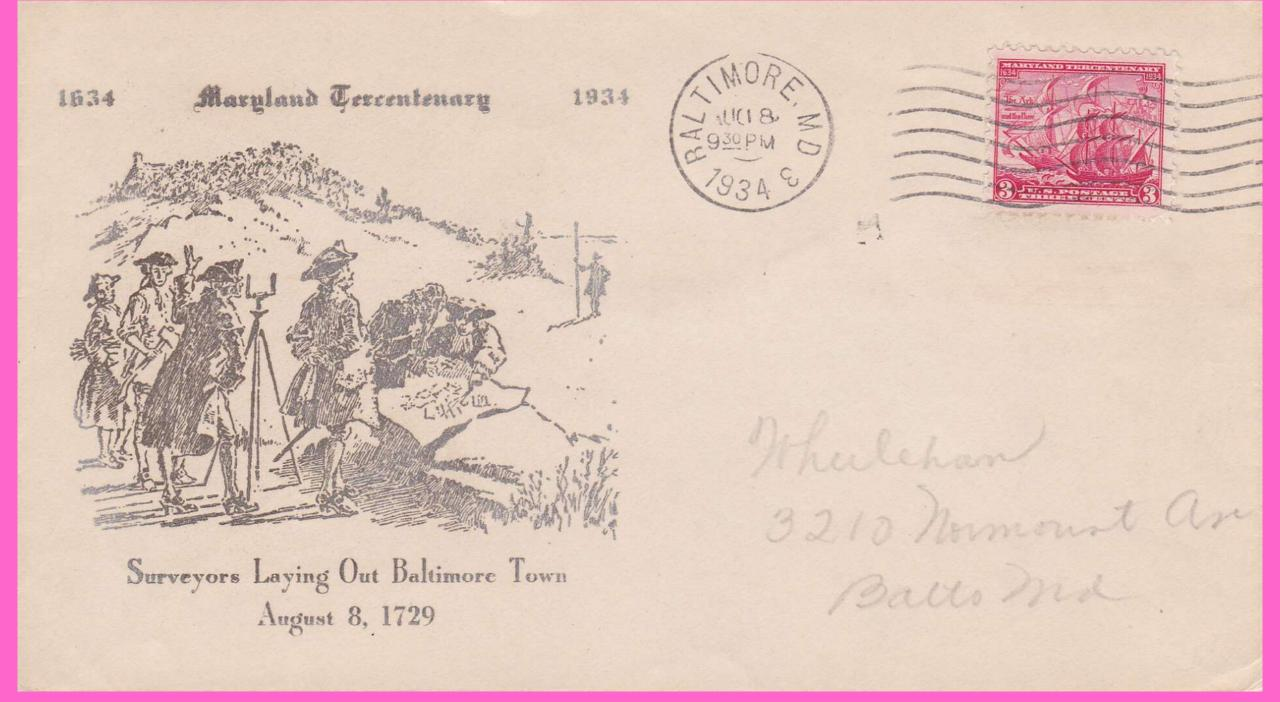
SEF

14. P.M.


1929

QUEEN CITY STAMP & COIN CO. STAMP COLLECTORS' SUPPLIES 604 Race Street, Room 34, CINCINNATI, O.
















INVENTOR SCIENTIST ASTRONOMER



The First American Black Man of Science








American scientist and mathematician born in Baltimore County, Maryland. He assisted Major Andrew Ellicott in surveying the 10-mile square of the Federal Territory for a new National Capital in 1791.






15 8



FIRST DAY OF ISSUE










Lonstan

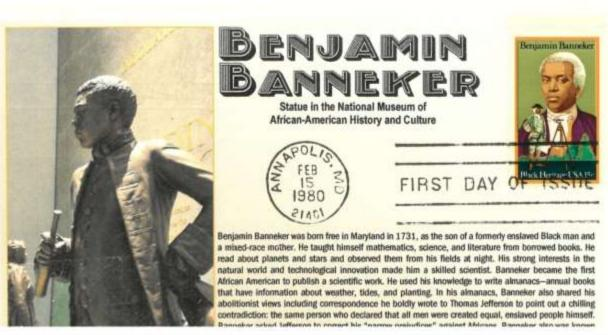
Nation's Capital in 1791.

BY GEORGE WASHINGTON TO HELP SURVEY WASHINGTON D.C.


CANIO C















Ralph E. Hill 44 Appleblossom Lane Taunton, Massachusetts 02780



72171 JAPANESE CHERRY BL. BROMS, RIVERSIDE DRIVE, POTOMAC RIVER, WASHINGTON, D. C.

8219. COPYRIGHT, 1802, BY DETROIT PHOTOGRAPHIC CO.











ENTRY OF BENJAMIN BANNEKER QUARTER DESIGN FOR DISTRICT OF COLUMBIA CONTEST





Artist renderings of D.C. commemorative quarter finalist designs

THREE QUARTER DESIGNS FINALISTS FOR THE DISTRICT OF COLUMBIA COMPETITION WITH BB'S ENTRY COMING IN THIRD WITH A COMMENDABLE 31% OF THE TOTAL VOTE




1940 US STAMPS WITH JAMES WHISTLER AND THE PAINTING OF HIS MOTHER ON AN FDC.

1982 BHUTAN STAMP AND FDC FOR GW's 250TH BIRTHDAY WITH GW SURVEYING

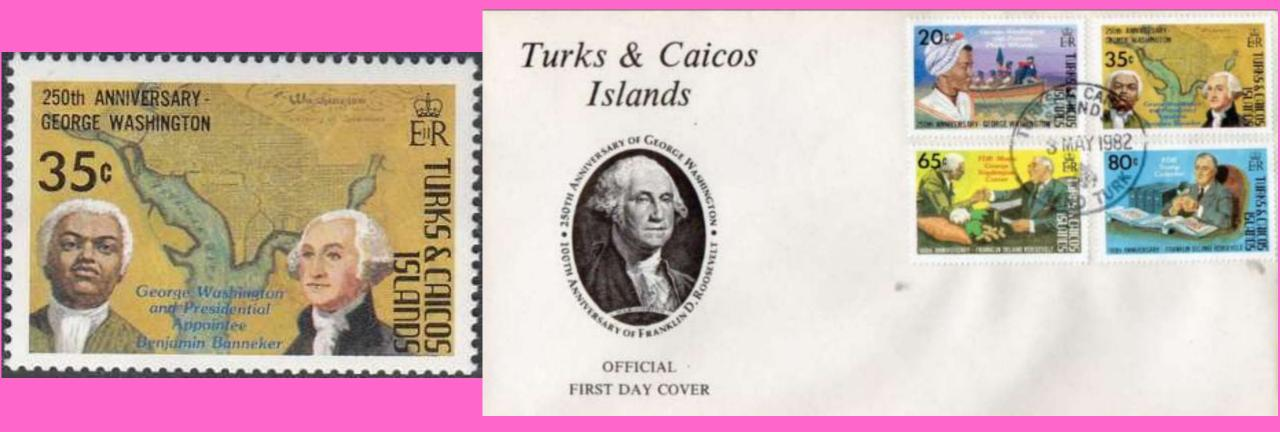
BHUTAN 234

OFFICIAL FIRST DAY COVER









1982 TURKS & CAICOS ISLANDS STAMP AND FDC FOR GW's 250TH BIRTHDAY FEATURING BENJAMIN BANNEKER AND GEORGE WASHINGTON TOGETHER.





The Sesquicentennial of the

Coast and Geodetic Survey



THE COAST AND GEODETIC SURVEY had the beginning in February, A 1807, When UE President Thomas Jefferson was authorized by Congress to establish an agency for surveying and charting the coastal regions of the United States. If was the first technical bureau in the Federal Government, and has been serving the Nation for the past 150 years by providing accurate, marine charts and related technical information on tides and currents, geodetic control, and geophysics. More recently it has been providing aeronautical charts for the United States and possessions. Originally under the Treasury Department, and later a part of the Navy Department, it has been a bureau in the Department of Commerce since early in this century.

tto I

- FLEETWOOD COVER SERVICE, PLEASANTVILLE, N. Y.



Accent





THE FIRST AND, SO FAR, THE ONLY **STAMP WITH A FEMALE SURVEYOR ON IT? ISSUED BY THE REPUBLIC OF IRELAND IN 1986 AS PART OF A SERIES CALLED "WOMEN IN** SOCIETY"

ISRAEL STAMPS & FDC FROM 14 MAY 1948 AND 1955.

הרו



2011 Finland 10 Euro Coin with Geologist Pehr Kalm Surveying.



1962 Finland stamp for 150 years of Land **Surveyors Board: Maanmittaushallitus** with 4 different **FDC** issues.



Jakobstads Filatelister r.f.



FRIMÆRKEAFE: MAGASIN KERENHAVN, DANMARK







SUOMI











Varatuomari Arvo Haapsamo Oulu, Firkkokatu 29 A 8



1987 FALKLAND ISLANDS STAMP AND FDC TO HONOUR 100 YEARS THE CORPS OF THE ROYAL ENGINEERS – MILITARY SURVEY – SAPPER HILL

INDIAN 1967 STAMP AND FDC FOR THE BICENTENARY OF THE SURVEY OF INDIA





प्रथम दिवस आवरण FIRST DAY COVER

स्याव्य पास्त १६ व्हन सम्बद्ध के ओर

another actions that survey of INDIA



महान त्रिकोणमितीय सर्वेक्षण

THE GREAT TRIGONOMETRICAL SURVEY





2017 INDIA FDC WITH MINI-SHEET FOR 250TH YEAR SINCE THE GREAT TRIGONOMETRICAL SURVEY OF INDIA

1978 **NEPAL STAMPS** FOR 25TH **YEAR** SINCE **FIRST** ASCENT OF MT.

EVEREST

fereit fannens namenen defint aufeus einrest nulus four nectors unertreat only afgeits areas, are at a विजयते हुन्छ, बच्च एवं परावधको परवाह तार्व्य बाहुनिवरः माजवहरूपाई tann un minerait annit feren ucein en fereinit e i


anticertation events and an event land a ते-विष्टु मोगेट्राय समय प्रथम सारोहनको रचन अवन्ती मनापन बाज menurany of fash on sites good scoreman pairs faws summer surfaces :

Lying in the Mahalengur range of the Nepalese Himshryas Mt. Everest-the highest peak in the world is the anrivalied centre of attraction for mountaineering. For this majoric mountain, instinct with delty is permitting to step or its samult to the coursecors, anniatful of harddays and fulleres.

A set of two commonscritise stamps depicting inferent farm of Mi. Everent is being brought out today to much the 25th anniversary of its first ascent made by Sir Lifesand Billiory and Tenning Norgay with a sense of reverance. mands Lord of maintains.



(注:)据+会全于计算



Technical Details

1. Date of imus to 16th Jostha 2015 corresponding to 29th May 1978 2: Denomination (i) R. 2, 30. b) R. 4.00 a) Red brown and grey Celour b) Blue grey and Pes green 10 500,000 A. Oussaily b) 250,000 3.01 a 2.00 cms 5. Site 6. Perforation 2 13 x 11 7. Sheet. 2 35 Unwaurmarked adhesive paper E. Paper 1. Photogravure O. Process b K. Karmacharva 10. Designer (a) based on Photography by Dept. of Tourism 11. Printer in India Security Press, Nasik Read, India. Tomed by !--His Majesty's Government

Postal Services Department Negal Philatelic Burnau

KATHMANDU

Printed at Gorkhapatra Sanstian Press, Kathmundu



OF THE AUSTRIAN "GRUNDKATASTER" – LAND CADASTRE WITH BOUNDARY STONE STAMP AND SURVEYOR ILLUSTRATION.





200 YEARS OF ORDNANCE SURVEY Jesse Ramsden, instrument maker and his 'Great Theodolite' built in 1791.



Flown in Gazelle ZB629 of No. 32 Squadron from Royal Air Force Northols on the last flight to Headquarters, Royal Observer Corps at Royal Air Force Bentley Priory

000 Pilot: Flight Lieutenani Paul Logan RAF

Air Commodore G.M. Boddy OBE RAF Mrs. M. Boddy


Flight Time: 10minutes

Commandant Royal Observer Corps **Bentley Priory**

- 1 8 8 1



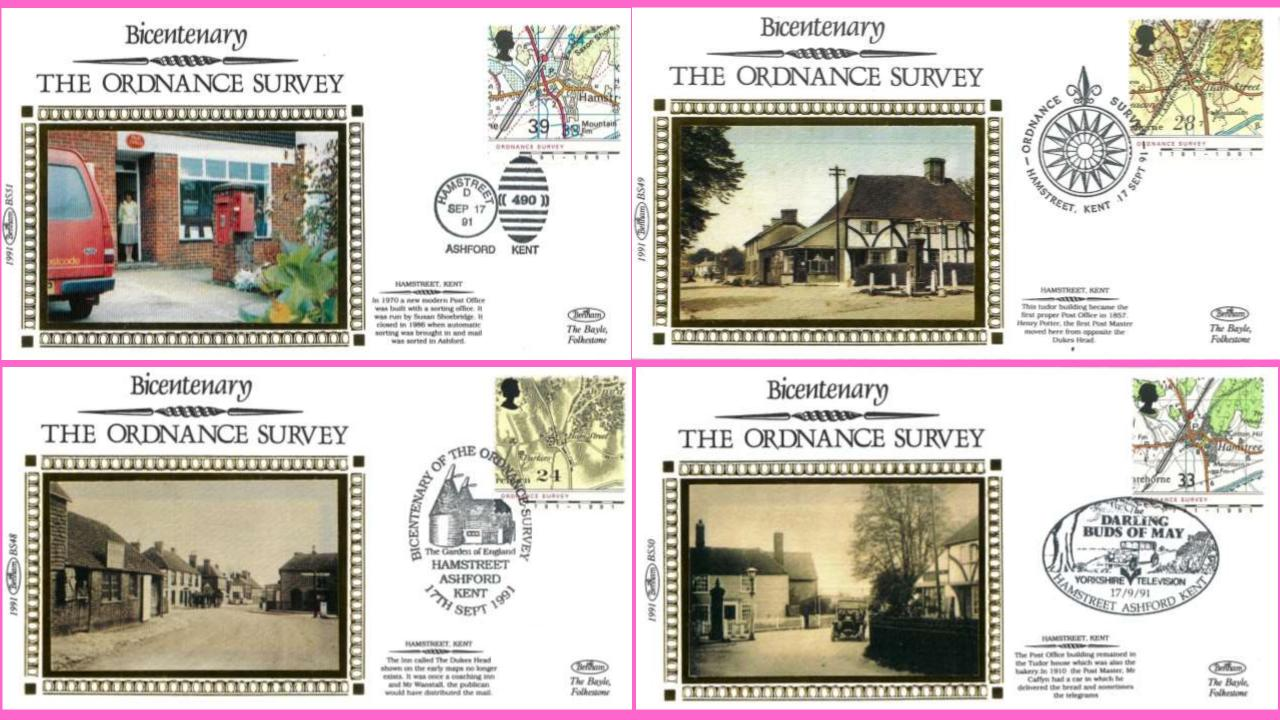
chorn 2






200 YEARS OF ORDNANCE SURVEY Three dimensional views created on a computer in 1991 using digitized map and contour information.

A. G. Bradbury, 3 Link Rood, Le








Philatelie Officer, Corps of Rayal Engineers, R.S.M.E.,

Chathem, Ke


UK ISSUES: 1974 FDC FOR THE 150TH YEAR OF THE 13 FIELD SURVEY SQUADRON.

1975 FDC TO MARK 150 YEARS OF THE 14TH FIELD SURVEY SQUADRON.





Philaselia Officer. Curps of Royal Engineers, R.S.M.E., Chatham, Kest.






R.5.M.F

MORE UK ISSUES: 1975 FDC FOR THE 150TH YEAR OF THE 16 FIELD SQUADRON RE.

19 TOPOGRAPHIC SQUADRON R.E.

1977 FDC TO MARK 150 YEARS OF THE 19 TOPOGRAPHIC SQUADRON RE.



1827-1977 ROYAL ENGINEERS SERIES No.36



Philatelis Officer, Corps of Royal Engineers, R.S.M.E., Chatham, Kent.



1984 UK FDC BY BRITISH COUNCIL WITH SURVEYING INSTRUMENT.



CANADA TRADE TOKENS, STAMP & FDC – HOLLAND & FLEMING.









Day of Issue Jo Canada Post Office Po







DAY BI ISSUE CANADA POST


JOUR I EMISSION POSTES CANADA



CANADA SIR SANDFORD FLEMING FDCs FROM 1977 AND 2002 WITH SURVEY INSTRUMENTS.



CANADA STAMPS AND FDCs WITH SURVEYORS, SURVEY GEAR & EXPLORER DAVID THOMPSON – 1957/2017.






David Thompson Explorer




Miss N. Wiltshire. 17 Moana Road. Kelburn. W. l. Wellington. New Zealand.







CANADA FDCs FROM 1961 WITH SURVEYORS & CANADA THEODOLITES.











Mrs. L. Cuddeback 564 Manitou Rd. Hilton, N. Y.









FIRST-DAY-COVER

HORTHLAND DEVELOPMENT

Issued as a tribute to the development of Canada's north, with its isolation broken by technological advances and a new source of national wealth opened.





Dr. O. G. Burns, Wing Bldg., Kamloops, B. C.



2021 CHINA 5 YUAN COIN WITH THEODOLITE AND TRAIN THROUGH THE MOUNTAINS JUST OPENED



SURVEY PARTY WORKING ON A NEW TRAIN LINE TO TIBET 2001.

2000 SLOVAKIA 500 sk COIN TO HONOUR FAMOUS SURVEYOR SAMUEL MIKOVINI





Belarus 2006 1 rublo [CuNi] **KM# 298** Struve Geodetic Arc



Germany West 1969 5 marchi [Ag.625] **KM# 126** Gerhard Kremer (Mercatore) (1512-1594)



Germany West 1977 5 marchi [Ag.625] **KM# 145** Carl Friedrich Gauss (1777-1955)



Germany West 1988 10 marchi [Ag.625] KM# 169 Carl Zeiss (1816-1888)



Lithuania 2015 20 euro [Ag.925] KM# 217 Struve Geodetic Arc



Moldova 2009 50 lei [Ag.925] KM#48 Struve Geodetic Arc



Portugal 1991 100 escudos [Bi-metallic: Al & bronze center - CuNi ring] KM# 645 Pedro Nunez (Petrus Nonius Salacensis) (1502-1578)



Russia 2018 2 rubli [Ag.925] KM# 398 225° anniversary of the birth of Friedrich Georg Wilhelm von Struve (1793–1864)



Ukraine 2016 5 hryvni [CuNiZn] KM# 259 Struve Geodetic Arc





LOCALITY MAP OF ASCENSION, ST. HELENA, TRISTAN DA CUNHA AND SIERRA LEONE




ASCENSION **STAMPS**

1987





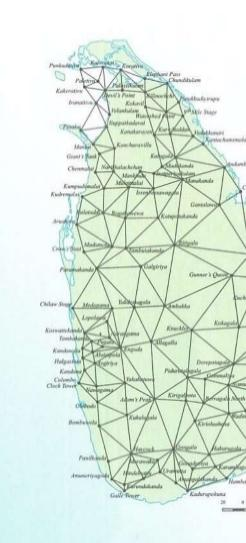






ST. HELENA STAMPS & FDC WITH STAMPS OF JOHN C. MELLISS PRINTS FROM BOOK TITLED: "ST. HELENA"





Cover

First Day

COOD.

9

IBIT OIT

முதல்

නවරය

30830



ශී ලංකාවේ පුරාතන සිතියම් இலங்கையின் பண்டைய வரைபடங்கள் Ancient Maps of Sri Lanka



Surveyors' Day of Sri Lanka

Ancient Maps of Sri Lanka

DIEFERT SITVS ORBIS





SRI LANKA IS THE ONLY COUNTRY OF WHICH I AM AWARE THAT HAS MINTED A STAMP ISSUE WITH FDC TO MARK "SURVEYORS' DAY" ISSUED IN 2020!



Adiran (f. Swomp, st. (p. 5 or moustain) Societation (1811 - 1833) Biomod S. donik (d. oc Spleich Scienterio (20) adopted S. donik (d. 100 Spleich Scienterio (20) adopted Scienterio (1811 - 1833)

මල්දින කවරය

முதல் நாள் உறை 🛤 FIRST DAY COVER

ශ් ලංකා මිනින්දෝරු දෙපාර්තමෙන්තුව 190 වැනි සංවන්සරය

இலங்கை நிலஅளவைத் திணைக்களம்

SRI LANKA SURVEY DEPARTMENT

190ம் ஆண்டு நிறைவு

190th ANNIVERSARY

190TH ANNIVERSARY OF SRI LANKA SURVEY DEPARTMENT WITH PORTRAIT SKETCH OF FIRST S-G CAPT. G. SCHNEIDER

SRI LANKA 1991 STAMP AND FDC

Carlor Carlo

SRI LANKA ALSO PRODUCED A STAMP AND FDC TO MARK 200 YEARS OF THE SRI LANKA **SURVEY DEPARTMENT IN 2000.**





ශී ලංකා මනින්දෝරු දෙපාර්තමේන්තුව இலங்கை நில அளவைத் தினைக்களம் SRI LANKA SURVEY DEPARTMENT





TWO MORE SRI LANKA SURVEYOR STAMPS 1986 AND 1987.





Pitcairn Islands Space Issue

This stamp issue commemorates the joint venture between the Governments of Great Britain and the United States of America in the mid 1960's. This top secret mission was to investigate the feasibility of building an airstrip on Henderson Island, part of the Pitcairn group in the South East Pacific.

Henderson was identified as a potential base to facilitate 'Polar Orbit' satellite recovery from the California launch site of Vandenberg Air Force Base.

This mission was conducted in 1966, and consisted of the uninhabited Henderson Island being surveyed by personnel of the United States Air Force with assistance from the satellite recovery vessel USNS Sunnyvale. The plan was submitted recommending the airstrip proceed but failed to gain support at higher levels and the project was abandoned.

In 1988 Henderson Island was declared a World Heritage Site. Today it is visited by just a few small cruise vessels and yachts and the Pitcairners still visit occasionally to collect Miro wood to carve as souvenirs for tourists.

2000 STAMP ISSUE BY PITCAIRN ISLANDS COMMEMORATING THE JOINT SATELLITE RECOVERY SURVEY MISSION CARRIED OUT WITH THE USA SHOWING THE SURVEYOR MEASURING FOR A PROPOSED AIRSTRIP ON HENDERSON ISLAND.







AUSTRALIAN ANTARCTIC TERRITORY 75th Amwersary of the South Magnetic Pole Expedition 1984




Charles J. Larue

80 Peter Baque Road

San Antonio, Texas 78209




British Teri ish Antarctic Tritory Antarctic erritory Ter 1 Sugar 76. H. my of thereast 9 MAR 1998 1 9 MAR 1930 HET DIE OF STAR PURST DUT OF BLAN **British Antarctic** British Antarctic Territory Territary The King of Sugar The History of Mapping Official First Day Cover



FIRST DAY OF ISSUE AUSTRALIAN ANTARCTIC TERRITORY

50TH ANNIVERSARY OF ANTARCTIC RESEARCH EXPEDITIONS











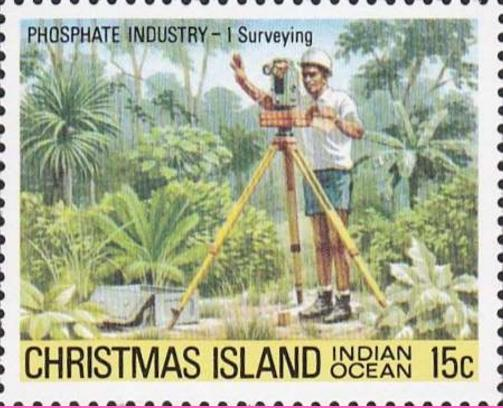
JOINT RUSSIA/AUSTRALIA ANTARTICA STAMPS FROM 1990 WITH SURVEY PARTY.









1980 CHRISTMAS ISLAND STAMP & FDC WITH SURVEYOR CARRYING OUT WORK FOR THE PHOSPHATE INDUSTRY.







FIRST DAY OF ISSUE / PREMIER JOUR D'EMISSION



STAMPS FROM ALGERIA WITH SURVEYORS










ARGENTINA POLAR SURVEYOR STAMP ISSUES FROM 1995, 2001 AND 2011.







2014 BAHAMAS SURVEY STAMPS




PRESIDENTS WASHINGTON, JEFFERSON AND LINCOLN WERE ALL DISTRICT SURVEYORS.

USA MT. RUSHMORE SOUVENIR \$ 1 MILLION, FDC FROM 1991 AND 1991 HALF DOLLAR AND ONE DOLLAR COINS OF ITS 50TH ANNIVERSARY.







BANGLADESH STAMP ISSUES WITH A MEASURING TAPE & MT. RUSHMORE FROM 1983 and 1976.






2007 & 2017 BELARUS STAMP MINI-SHEETS WITH STRUVE ARC NETWORK MAP AND SURVEYING INSTRUMENTS & MONUMENTS




BELGIUM POLAR SURVEY STAMPS FROM 1966 & 1971.





BERMUDA SURVEYING STAMPS WITH SURVEY INSTRUMENTS FROM 1999 AND 2005







S.Tomé e Príncipe

Livingstone foi o primeiro europeu a descobrir a catarata em 1855 e deu-lhe o nome de Vitória em homenagem à Rainha Vitória do Reino Unido.

Db 31,00

David Livingstone 1813–1873

2018 SAO TOME & PRINCIPE STAMP OF EXPLORER DAVID LIVINGSTONE MAKING **OBSERVATIONS** WITH A SEXTANT.



BRAZIL SURVEYOR STAMPS FROM 1992 AND 2015.

CENTENÁRIO DA MISSÃO CRULS - 1892 / 1992

Cr\$ 900,00 Brasil 92

RAMOS







25 AÑOS · INSTITUTO ANTARTICO CHILENO ONEDA DE CHILE

CHILE


\$150


SURVEYOR STAMPS FROM CHILE DATED 1996 AND 1989.





SURVEYOR STAMPS FROM **COSTA RICA** FROM **1989 AND** 2009.





1973 FDC FROM CUBA WITH SURVEY INSTRUMENT AND MAP STAMPS FOR "CARTOGRAFIA DE CUBA"

2016 STAMP FROM CUBA SHOWING ILLUSTRATION OF SURVEY PARTY WITH PLANS AND INSTRUMENT.

10

CUBA CORREOS 2016

GESTIÓN DE LA Jornada Nacional por SEGURIDAD VIAL la Seguridad Vial







SURVEYOR STAMPS FROM 2008, 1983 & 1987.



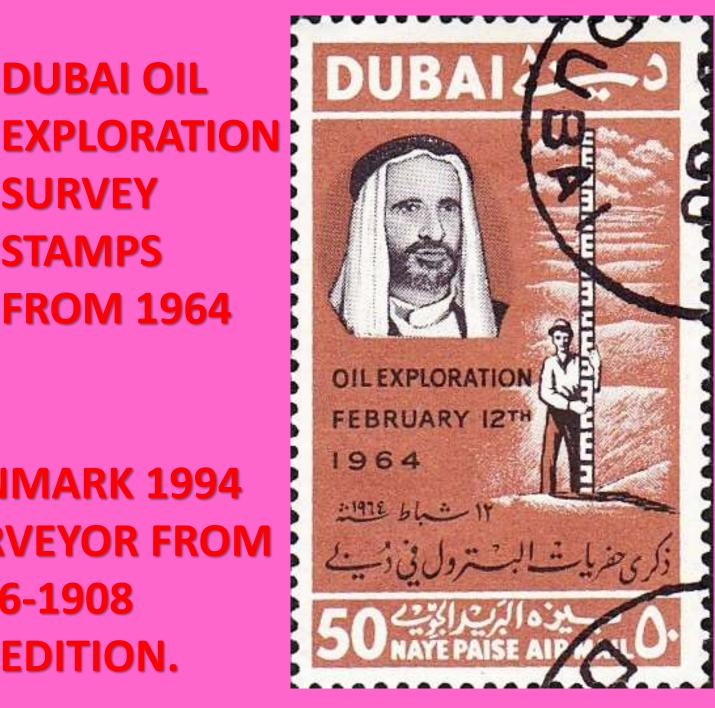
CARL VANG 2 de

DENMARK 1994 SURVEYOR FROM 1906-1908 **EXPEDITION.**

DUBAI OIL

SURVEY

STAMPS





2007 ECUADOR SURVEY STAMP FOR THE OCEANOGRAPHIC INSTITUTE.

1996 ETHIOPIA STAMP WITH SURVEYOR IMAGE FOR 25TH ANNIVERSARY OF THE UN VOLUNTEERS SERVICE.


HYDRO SURVEYING STAMPS FROM THE FAROE ISLANDS 1993.






SET OF FOUR STAMPS ISSUED IN GERMANY IN 1981 SHOWING OPTICAL INSTRUMENTS INCLUDING AN 1800 ALT-AZIMUTH GEODETIC INSTRUMENT, 1775 OCTANT, 1810 THEODOLITE AND SEXTANT FROM 1830.







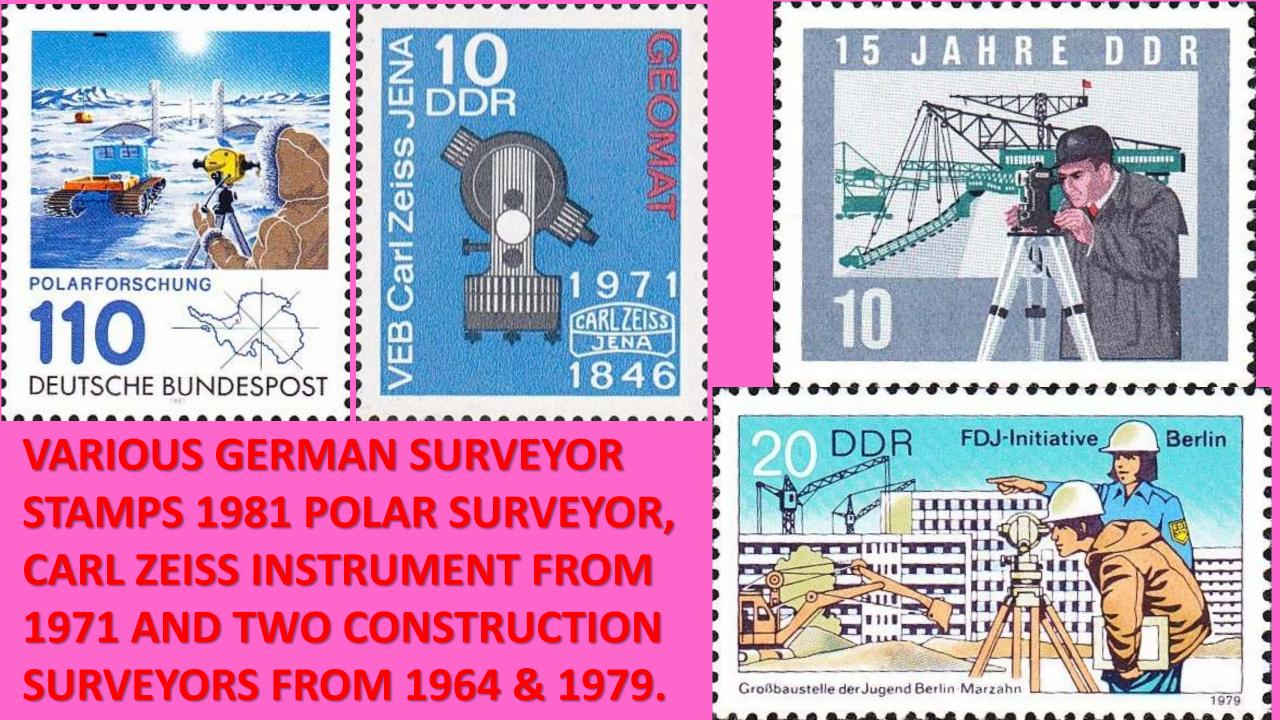













Q.O.10 Q.0.09 DEL POINT 1100 ADDS OF MOEDIERIA AL SERVICIO DEL POIS GHABADOS EN ACERO GUATEMALA E A - DAM GRAEADOS EN ACERO GUATEMALA C.A.

GUATEMALA 2015 STAMPS WITH SURVEYORS IN SKETCH





ANNIVERSARY OF THE TOWN'S FOUNDATION.


TWO STAMPS FROM HUNGARY THE FIRST BEING A 1987 STAMP **OF A SURVEY PARTY IN AFRICA ON THE 100TH ANNIVERSARY OF** THE TELEKI SAMUEL EXPEDITION.

MAGYAR

POSTA

1957-1974 1994 25 TAHUN BAKOSURTANAL REPUBLIK INDONESIA EPUBLIK INDONESIA

INDONESIA SURVEYOR STAMPS FROM 1974 AND 1994.



IRAN 1992

TWIN SURVEYOR STAMPS FROM IRAQ IN 1971.







2019 JAPAN SHEET OF TEN STAMPS TO COMMEMORATE "MODERN SURVEY 150TH ANNIVERSARY"







2006 KAZAKHSTAN STAMP WITH MAN AND SURVEY DEVICE. **1971 KENYA/UGANDA/ TANZANIA SURVEYOR STAMP FOR THE CONVERSION TO METRIC MEASUREMENT.**



🏷 바른땅



1984 LAOS STAMP WITH ROAD CONSTRUCTION SURVEYOR SURVEY TEAM.




2011 LATVIA STAMP MINI-SHEET WITH WILHELM STRUVE, HIS GEODETIC THEODOLITE, TRIG TOWER AND TRIANGULATION MAP.



2009 LITHUANIA STAMPS WITH GEODETIC INSTRUMENTS, WILHELM STRUVE, SURVEY PILLAR AND SURVEY TRIGONOMETRIC NETWORK THROUGH VARIOUS TOWNS.




M REPOBLIKAN ' I A D A G A S I K A R A



1994 MADAGASCAR STAMP WITH ROMAN SURVEYOR & GROMA


<complex-block> Malaysia 202 90 sen Malaysia 202 90 sen Malaysia 202 <pMalaysia 202</p> Malaysia 202 <pMalaysia 202</

2012 MALAYSIA STAMPS WITH POLAR SURVEYOR AND PENGUINS PLUS WORLD MAP OF LOCALITY.




2016 MOLDOVA MINI-SHEET OF STRUVE ARC FOR UNESCO.





MONTSERRAT 1999 WORLD TEACHERS' DAY STAMP WITH PLUMBBOB AND SURVEY LEVEL.




1984 NAURU **"SURVEYOR" STAMP.**

THE NETHERLANDS 19862014 NEW ZEALAND STAMPSTAMP WITH STAFFMAN"WOMEN AT SEA" SERIES OFAND ENLARGED VIEWFEMALE HYDROGRAPHICOF FACE OF SURVEY STAFF.SURVEYOR USING A SEXTANT.






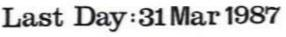





Mr K. G. Masters, Riverbank Tce, Waihi


NEW ZEALAND FDCs 1989 CENTENARY OF INSTITUTE OF SURVEYORS 1888-1988 AND DEPARTMENT OF LANDS "LAST DAY" 31 MARCH 1987.











CIVIL DEVELOPMENT



Mr. Elliot Levy 5742 Eggleston Street Orlando, Florida 32810

1983 NIGER STAMP & FDC SHOWING "L'ARMEE AU SERVICE DU DEVELOPPEMENT"




FROM 1972, 1988 AND 2006.



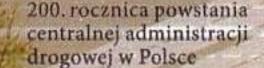






1967 PAPUA NEW GUINEA STAMP WITH ILLUSTRATION OF A THEODOLITE.

POLAND SURVEYOR STAMP FROM 2019.



M JEDRYSIK PWPW SA 2019

POLSKA 3,30 ZŁ




VARIOUS STAMPS FROM PORTUGAL WITH SURVEYING THEMES.













1965 UAR STAMP WITH SURVEY INSTRUMENT.



RUSSIAN POLAR STAMPS FROM 1962 AND 1990.



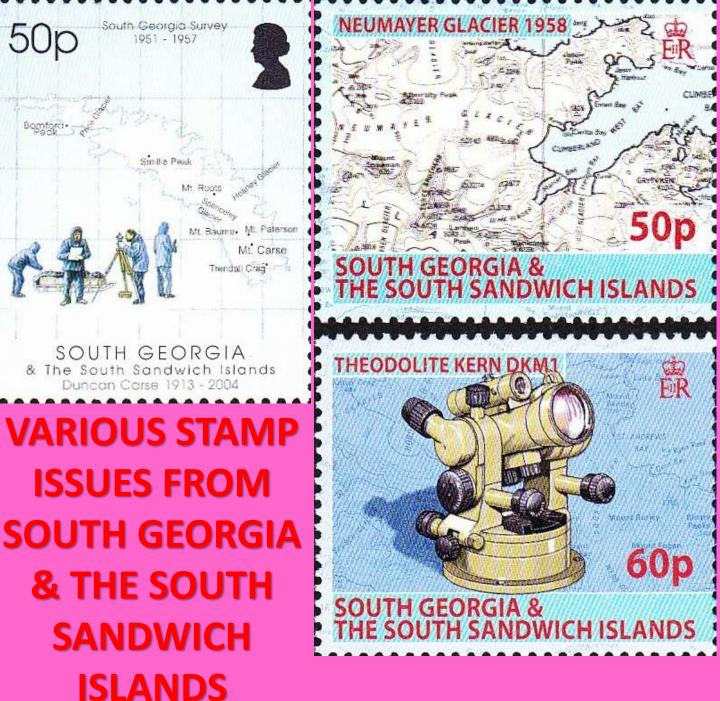


FELLUROMETER 1979 **1979 SOUTH AFRICA STAMP AND FDC** WITH DR. RICHARD WADLEY WHO **INVENTED THE TELLUROMETER.**











2005 FDC SOUTH GEORGIA & THE SOUTH SANDWICH ISLANDS FOR DUNCAN CARSE 1913-2004 WITH SURVEY PARTY STAMP




1951 TWIN SURVEYOR STAMP ISSUE FROM SPANISH GUINEA (NOW EQUATORIAL GUINEA)



official first day cover




1971 SURINAME FDC WITH MOGGE MAP 300th ANNIVERSARY



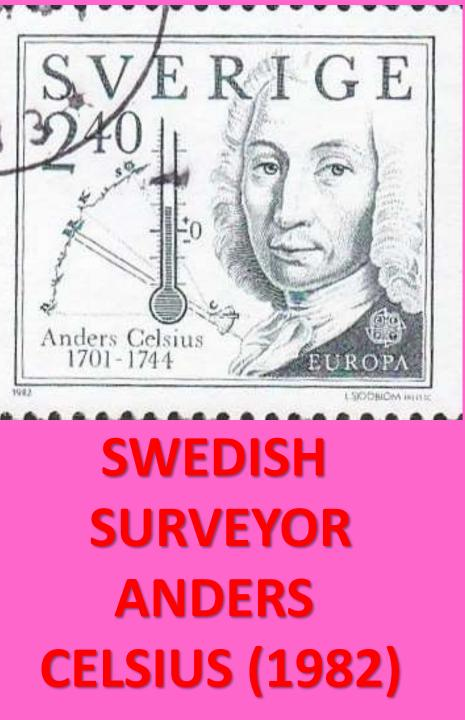


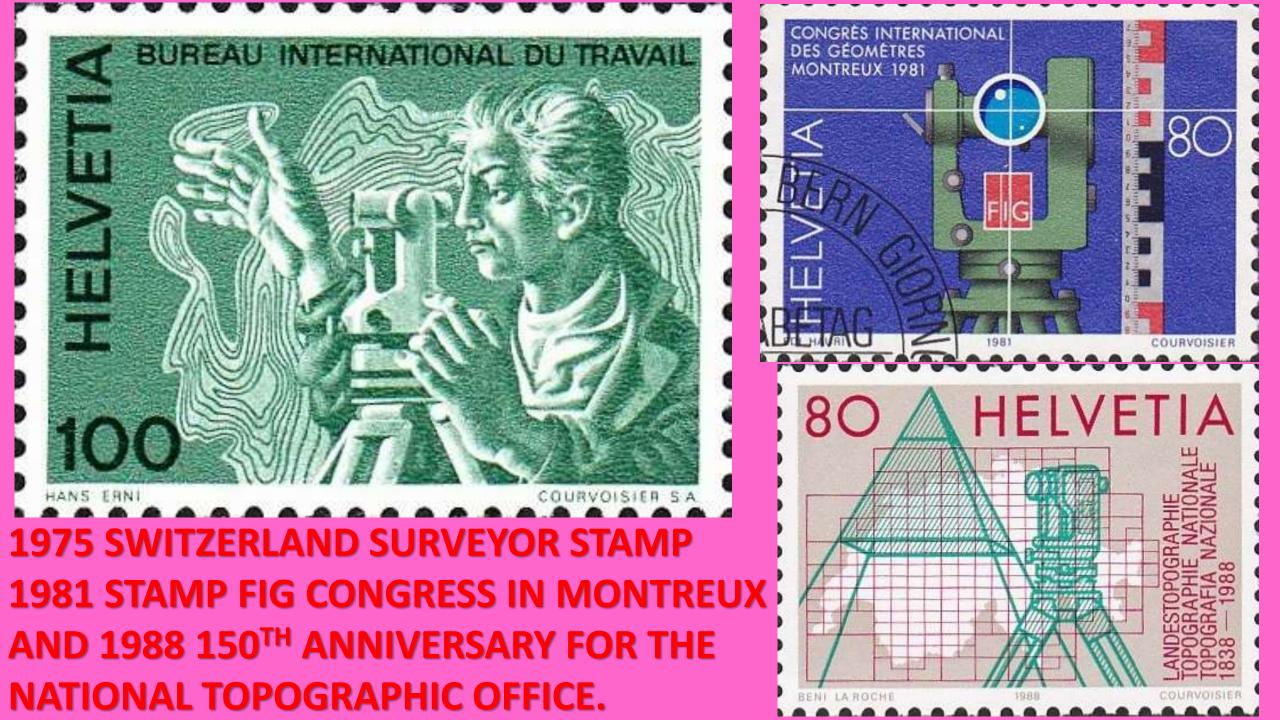


E 86




SWEDEN 1989 POLAR SURVEYOR AND STRUVE ARC THEODOLITE.








THAILAND 1991 STAMP FOR LAND TITLING PROJECT WITH AUSTRALIA AND 2001 FDC FOR 100 YEARS OF DEPARTMENT OF LANDS.






STAMP AND FDC FROM THAILAND TO HONOUR THE CENTENARY OF THE ROYAL THAI SURVEY DEPARTMENT IN 1985.



ROYAL THAI SURVEY DEPARTMENT










TUNISIA STAMPS FROM 1973 -**UNESCO CARTHAGE** & 1985 FOR 100TH **ANNIVERSARY OF** THE OFFICE OF **TOPOGRAPHY AND CARTOGRAPHY.**

TURKEY SURVEYOR STAMP FROM 1972.



2009 UKRAINE STAMPS WITH GALILEO, GEODETIC SURVEY INSTRUMENT & MAP OF THE SOLAR SYSTEM.






1967 UN SURVEYOR STAMP FOR "SHELTER FOR THE HOMELESS"



1981 & 1991 URUGUAY STAMPS FOR 150 & 160 YEARS OF THE TOPOGRAPHIC OFFICE.



SET OF 4 VIETNAM STAMPSWITH ILLUSTRATION OFTHEODOLITE & TRACTORFROM 1959.1950 STAMP FROM THEWITH SURVEY PARTY.

NRJUGOSL

THANK YOU VERY MUCH FOR YOUR **ATTENTION!**