


11-15 SEPTEMBER 2022 Warsaw, Poland

Volunteering for the future -Geospatial excellence for a better living

Strengthening NSDI – Using IGIF to Support the Process



















11-15 SEPTEMBER 2022 Warsaw, Poland

Volunteering for the future – Geospatial excellence for a better living

National Agency of Public Registry – NAPR

Founded in 2004
Agency under the Ministry of Justice of Georgia

Geospatial data related responsibilities:

Land registration and cadastre

Geodesy and mapping

Address Registry

Coordinating creation and development of NSDI

Core Products and Services:

Land registration

Land & cadastral Information

Topographic & interactive maps

Orthophoto & satellite imagery

Addresses

Basic geospatial data

Full Member of EuroGeographics, Affiliated Member of FIG

















11-15 SEPTEMBER 2022 Warsaw, Poland

Volunteering for the future – Geospatial excellence for a better living

SDI Development in Georgia



09/10/2013, Governmental Decree No 262

NSDI Governance Structure NAPR – NSDI National Coordinator

2015-2019

- Legal and policy draft documents:
 - NSDI Law
 - Metadata Regulation and National Profile
 - National Profile of Data Product Specification
 - NSDI Strategy and Action Plan
 - Communication Strategy and Action Plan; and Education Strategy
 - Data Framework Government Resolution on Geodata Categorization, etc.
- Geoportal v1.0.; metadata catalogue
- Core geospatial data
- Partnerships with different stakeholders





















PLATINUM SPONSOR:









11-15 SEPTEMBER 2022 Warsaw, Poland

Volunteering for the future -Geospatial excellence for a better living

Norwegian Support – IGIF




Norwegian Ministry of Foreign Affairs

February 2021 – IGIF Implementation























11–15 SEPTEMBER 2022 Warsaw, Poland

Volunteering for the future – Geospatial excellence for a better living

Baseline Assessment and Report

Governance and Institutions 42 Governance and Institutions Policy and Legal 49 Communication Financial 31 62 Data Financial Capacity Innovation 35 Standards 30 Partnerships 59 Partnerships Capacity and Education 37 Communication and Engagement 45

Overall score: 43.3















11-15 SEPTEMBER 2022 Warsaw, Poland

Volunteering for the future – Geospatial excellence for a better living

Geospatial Alignment to Public Policy Drivers of Georgia and Socio-Economic Impact Assessment



Economic, Societal and Environmental Benefits

- Public administration
- Environment and forestry
- Disaster preparedness and response
- Land administration
- Economic development and national infrastructure
- Regional development
- Urban planning and management
- Greater private sector investment, new jobs
- Foreign policy, national security
- Agriculture, increasing crop yields
- Health care
- Better asset management for utilities, etc.

Government Business Citizens














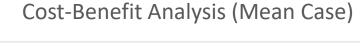


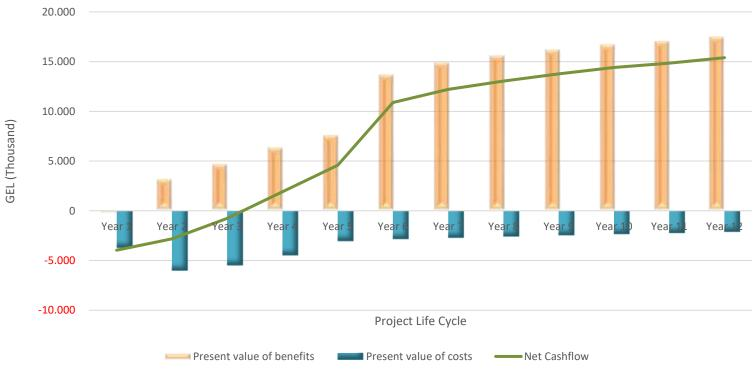
11-15 SEPTEMBER 2022 Warsaw, Poland

Volunteering for the future -Geospatial excellence for a better living

Socio-Economic Impact Assessment





















11-15 SEPTEMBER 2022 Warsaw, Poland

Volunteering for the future -Geospatial excellence for a better living

Action Plan

- 54 inter-dependent actions an integrated roadmap with outlines of costs and timeframes
- Implementation period: 5 years
- Operational period: 7 years

AUTHORITATIVE DATA

High quality up-to-date geospatial data for evidence-based decision making.

KNOWLEDGE AND INNOVATION

Awareness knowledge

and skills in geospatial

technologies.




ACCESSIBLE AND USABLE

A Geoportal that provides an online integrated information resource

COLLABORATION AND VALUE

Cross-sector coordination and partnerships to sustain value for end users.

















11–15 SEPTEMBER 2022 Warsaw, Poland

Volunteering for the future – Geospatial excellence for a better living

2030 Agenda – Sustainable Development Goals

Data Theme / Sustainable Development Goal (SDG)	1	2	3	4	5	6	7	8	9	10	11	12	13	14	15	16	17
	No poverty	Zero hunger	Good health	Quality education	Gender equality	Clean water & sonitation	Affordable clean energy	Decent work and economic growth	Industry, innovation & infrastructure	Reduced inequalities	Sustainable cities & communities	Responsible consumption 8 production	Climate action	Life below water	Life on land	Peace, justice & strong institutions	Partnerships for the goals
Addresses				×		×	×		×		×						
Buildings & Settlements	×		×	×		×	×		×		×	×	×				
Elevation & Depth	ж	×	×			×	X:				ж		×	×	×		
Functional Areas	×	×	×	×	х	×	×	ж	×	×	х			×			х
Geographical Names	×	×	×	×	ж	×	×	×	х	×	×	×	×	х	×	×	×
Geology & Soils		×	×			20	X1	×	×		×	х	×	×	×		
Land Cover/Land Use	×	×	*		×	×	×	×	×		×	×	×	×	×		
Land Parcels	×	×						х	Х	×	×					×	
Ortholmagery		×				×			×		×			×	×		
Physical Infrastructure			×	×		(X)	X		×		×						
Population Distribution	×	×	*	×	×	×	×	×	×	×	×	×	×	×	×	×	×
Transport Networks		×	-8					×	×		х						
Water		×	×			х	×		×		×	×	×	×	х		
Global Geodetic Reference Framework		×				×	×	×	×	×	×	×	×	×	×	×	

Linkages to National Priorities:

- Registration of Land Plots/ Cadastre
- Addresses













11-15 SEPTEMBER 2022 Warsaw, Poland

Volunteering for the future – Geospatial excellence for a better living

IGIF to Strengthen NSDI

Mid-term results and ongoing activities

Revised NSDI draft law, pending adoption (Action 2.3)

Project on completion and streamlining of Address Registry (Action 4.5)

Maintenance and completion of topographic base maps (Action 4.9)

5-year plan developed for aerial capture and orthophoto production (Action 4.10)

Geoportal upgrading - back on the agenda (Action 5.1)

National map portal developed for citizens, including mobile application (Action 5.3)

Resumed/enhanced communication between NSDI actors (Actions 7.1, 7.5, 9.4),

. . .













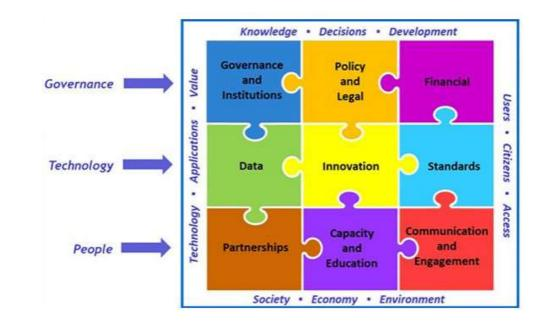
11-15 SEPTEMBER 2022 Warsaw, Poland

Volunteering for the future – Geospatial excellence for a better living

IGIF – Georgian Case

IGIF - A forward-looking framework and effective tool for strengthening geospatial arrangements and NSDI

















11-15 SEPTEMBER 2022 Warsaw, Poland

Volunteering for the future -Geospatial excellence for a better living

